

Project Plan and Reinvestment Zone Financing Plan Reinvestment Zone Number Ten City of Mesquite (Polo Ridge)

September 2018





Table of Contents

City of Mesquite

Department of Economic Development

David Witcher

Director of Economic Development

Phone: (972) 216-6340 Mobile: (682) 540-4480

E-mail: dwitcher@cityofmesquite.com

Kim Buttram

Assistant Director of Economic Development

Phone: (972) 216.6446 Mobile: (214) 212.4997

E-mail: kbuttram@cityofmesquite.com

1515 N. Galloway Ave. Mesquite, TX 75149

Description of the Zone	
ntroduction	3
Actions Taken to Date	4
TIRZ Boundary Description	5-9
Project Plan	
Existing Uses and Conditions	10-12
Future Land Use and Zoning	13-17
Estimated Non-Project Costs	18
Estimated Project Costs and Descriptions	19-26
Financing Plan	
Financial Feasibility	27
Revenue Summary	28-29
Cost-Benefit	30-33
Revenue Projections	34-35
TIRZ Increment Revenue Projections	36-38
Ordinances	
TIRZ Designation Ordinance No. 4525	39-41



Introduction

Tax Increment Financing Program

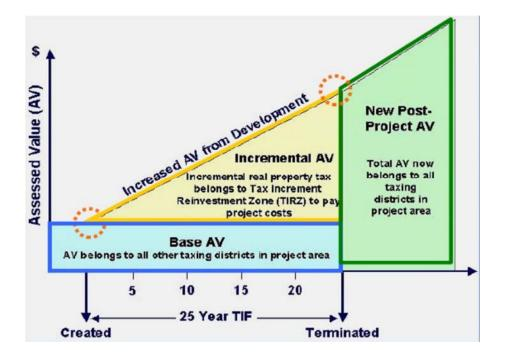
Chapter 311 of the Texas Tax Code (the TIRZ Act) authorizes the governing body of a municipality to promote redevelopment of a contiguous or noncontiguous geographic area by designating it a Tax Increment Reinvestment Zone (TIRZ). The future value of private investment within a TIRZ is leveraged to finance public improvements, to enhance existing public infrastructure, and to maximize the benefits of other incentive tools. Public investment in TIRZ, using tax increment as a financing mechanism, stimulates private sector investment in areas of the City that would not otherwise attract market interest. Taxing entities, including school districts, can opt in at a participation rate of their choosing, electing to contribute 0% to 100% of their tax increment into the zone.

Key Points:

- Chapter 311 of the Texas Code controls all procedures for the creation of a TIRZ
- Base value is assessed value in year TIRZ is designated (as of January 1)
- Development over time increases assessed value
- Higher assessed value results in additional real property tax revenues

Once a TIRZ has been established, incremental real property taxes resulting from new construction, public improvements and redevelopment efforts accrue to the various taxing entities. Local taxing entities retain the right to determine the amount of the tax increment. The City enters into written Interlocal Agreements with all participating taxing entities to specify: (1) the conditions for payment of tax increment into a tax increment fund, (2) the portion of tax increment to be paid by each entity into the tax increment fund, and (3) the term of the Interlocal Agreement.

The amount of a taxing unit's tax increment for a year is the amount of property taxes levied and collected by the unit for that year on the "captured" appraised value of real property taxable by the unit and located in the TIRZ. Captured appraised value is the total appraised value of all real property taxable by the unit and located in a TIRZ for that year less the total appraised value of taxable real property in the base year (the year in which zone was designated by ordinance).



Board of Director Responsibilities

The TIRZ Board prepares and adopts a project plan and a reinvestment zone financing plan and submits the plans to the City Council that designated the zone. Once a TIRZ project and financing plan has been approved by the City Council, the Board monitors the ongoing performance of the TIRZ by reviewing the construction status of proposed public improvements and amenities, reviewing the status of the tax increment fund, approving amendments to the project and financing plan, and recommending certain actions by City Council related to the TIRZ. The TIRZ Board must comply with the Texas Open Meetings Act as well as with all subsequent City Code provisions for City Boards and Commissions, to the extent that there is no conflict with the TIRZ Act.

Polo Ridge TIRZ No. 10 Actions Taken to Date

In 2007, the City entered into an agreement with Forney Acquisitions, LP to develop 822.1 acres located in the City's ETJ at the intersection of FM 2757 and Kelly Road as a high quality residential development along the IH-20 Corridor. After the recession, In 2017, the new owner, BDMR Development, LLC, approached the City and proposed terms for a new agreement, and on October 16, 2017, the City Council authorized the City Manager to negotiate a new development agreement with the requirement that the developer request voluntary annexation into the City Limits.

On November 6, 2017, the Developer filed a petition for the creation of the Polo Ridge PID. The City Council passed Resolution No. 57-2017 calling for a public hearing to consider the creation of the Polo Ridge PID and Resolution No. 58-2017 calling for a public hearing to create the Polo Ridge TIRZ and directed City staff to prepare a Preliminary Reinvestment Zone Financing Plan.

On December 4, 2017, the City Council directed the City Manager to finalize and execute a development agreement with BDMR Development, LLC, and the Polo Ridge Fresh Water Supply District. Under the new concept plan the development would consist of 1,012 single-family residential lots of varying sizes, from 1-acre to lots ranging from 125-foot wide to 60-foot wide. The City Council also passed Resolution No. 76-2017 creating the Polo Ridge PID and authorized up to \$30 million in special assessment revenue bonds to finance a portion of the development.

On December 4, 2017, after holding a public hearing, the City Council passed Ordinance No. 4525 creating Reinvestment Zone Number Ten for a duration of 31 years, expiring on December 31, 2048, if not sooner terminated, and the tax increment for the TIRZ was set at fifty-one percent (51%) of the total value of the ad valorem tax collected on all real property within the TIRZ. The TIRZ revenues would be used to reduce a portion of the assessments to the property owners.

On February 15, 2018, the Developer filed a petition to dissolve the Polo Ridge PID and filed a petition to create the Polo Ridge PID No. 2 that would authorize up to \$35 million in bond financing. On March 5, 2018, the City Council approved the Polo Ridge Development Agreement, which became effective on April 12, 2018.

On April 16, 2018, the City Council passed Resolution No. 24-2018, creating the Polo Ridge Public Improvement District No. 2 to finance the cost of certain authorized public improvements that confer a special benefit to property located within the PID as authorized by State law.

The City will levy assessments based on lot type in an amount sufficient to pay debt service on the bonds and the TIRZ will provide up to 51 percent of the City's ad valorem tax increment based on a tax rate of \$0.687 per \$100 valuation for a period of up to 31 years or until the amount of TIRZ revenues placed in the TIRZ account totals \$29,740,198, whichever comes first.

Under terms of the Development Agreement, the Polo Ridge Fresh Water Supply District will dissolve and the City will provide retail water and sewer service to the development. The City will annex the property after the first series of PID bonds are issued.

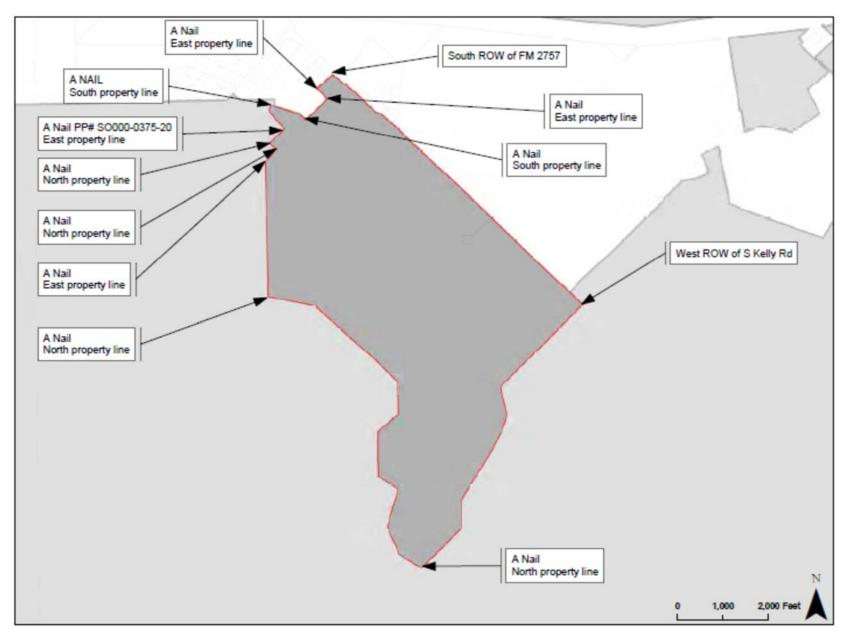
Board Recommendation

The Board has prepared and adopted, and recommends to the City Council this *Reinvestment Zone Project and Financing Plan for Reinvestment Zone Number Ten, City of Mesquite, Texas (Polo Ridge)* for approval, including a TIRZ Agreement with the City pursuant to which the City will contribute a portion of its ad valorem tax increment into a tax increment fund to pay the costs of public works, public improvements, programs, and other projects benefiting the Zone through payment of public improvement district special assessment revenue bonds (including interest and other financing costs of such bonds) issued by the City to finance those costs.

The Board finds that the Zone is feasible, and that TIRZ Project and Financing Plan is in the best interest of the City of Mesquite.

Polo Ridge TIRZ No. 10 Boundary





BEING a tract or parcel of land situated in the Andrew Nail Survey, Abstract No. 355, the V. Herd Survey, Abstract No. 235, and the S.L. Woolridge Survey, Abstract No. 594, Kaufman County, Texas, and being part of that tract of land described in a Deed to Forney Acquisitions L.P., as recorded in Volume 2603, Page 292 of the Official Public Records of Kaufman County, Texas, and being more particularly described as follows:

BEGINNING at a point for corner in the Southwesterly line of F.M. Highway No. 2757 (a variable width right-of-way), said point being the most Northerly Northeast corner of a tract of land described in a Deed to Kathlena Kelly Sanders, per Deed recorded in Volume 1348, Page 252 of the Deed Records of Kaufman County, Texas;

THENCE in a Southeasterly direction, along the Southwesterly line of said F.M. Highway No. 2757, and along a non-tangent curve to the left having a central angle of 05 degrees 05 minutes 39 seconds, a radius of 5779.58 feet, a chord bearing of South 49 degrees 06 minutes 43 seconds East, a chord distance of 513.69 feet, and an arc length 513.86 feet to a concrete monument found for corner;

THENCE along the Southwesterly line of said F.M. Highway No. 2757 as follows:

South 51 degrees 25 minutes 16 seconds East for a distance of 215.11 feet to a concrete monument found for corner;

South 42 degrees 32 minutes 14 seconds East for a distance of 309.76 feet to a concrete monument found for corner;

South 50 degrees 16 minutes 50 seconds East for a distance of 254.13 feet to a concrete monument found for corner;

South 62 degrees 55 minutes 48 seconds East for a distance of 125.71 feet to a point for corner;

South 47 degrees 23 minutes 49 seconds East for a distance of 306.97 feet to a concrete monument found for corner;

South 53 degrees 46 minutes 08 seconds East for a distance of 101.75 feet to a concrete monument found for corner;

South 45 degrees 41 minutes 40 seconds East for a distance of 2153.23 feet to a concrete monument found for corner;

South 45 degrees 07 minutes 18 seconds East for a distance of 3376.01 feet to a concrete monument found for corner at the beginning of a curve to the right;

Southeasterly, along said curve having a central angle of 13 degrees 33 minutes 53 seconds, a radius of 1095.92 feet, a chord bearing of South 38 degrees 20 minutes 22 seconds East, a chord distance of 258.85 feet and an arc length of 259.46 feet to a point for corner in the center of Kelly Road, said point being the most Northerly East corner of the above cited Forney Acquisitions tract;

THENCE South 44 degrees 15 minutes 13 seconds West departing the Southwesterly line of said F.M. Highway No. 2757, along the Southeasterly line of said Forney Acquisitions tract, and along the center of said Kelly Road, for a distance of 2543.09 feet to a 5/8" iron rod found for corner at an angle point in said road;

THENCE South 12 degrees 26 minutes 22 seconds East along the center of said Kelly Road, and along the Southeasterly line of said Forney Acquisitions tract, for a distance of 638.25 feet to a 1/4" iron rod found for corner at an angle point in said road;

THENCE South 18 degrees 10 minutes 39 seconds West along the center of said Kelly Road, and along the Southeasterly line of said Forney Acquisitions tract, for a distance of 350.54 feet to a 1/4" iron rod found for corner at an angle point in said road;

THENCE South 25 degrees 07 minutes 52 seconds West along the center of said Kelly Road, and along the Southeasterly line of said Forney Acquisitions tract, for a distance of 642.84 feet to a 1/2" iron rod found for corner at an angle point in said road;

THENCE South 31 degrees 18 minutes 55 seconds West along the center of said Kelly Road, and along the Southeasterly line of said Forney Acquisitions tract, for a distance of 1148.50 feet to a 60d nail found for corner at an angle point in said road;

THENCE South 02 degrees 53 minutes 11 seconds West along said Kelly Road, and along the Southeasterly line of said Forney Acquisitions tract, for a distance of 696.69 feet to a point for corner in the Northwesterly line of a tract of land described as the Second Tract in a Deed to Patrick C. Kelly, as recorded in Volume 1348, Page 265 of the Deed Records of Kaufman County, Texas;

THENCE South 43 degrees 34 minutes 26 seconds West along the Northwesterly line of said Patrick C. Kelly tract, for a distance of 610.80 feet to a point for corner at the beginning of a non-tangent curve to the left;

THENCE in a Northwesterly direction, along said non-tangent curve to the left having a central angle of 12 degrees 45 minutes 15 seconds, a radius of 5280.00 feet, a chord bearing of North 77 degrees 00 minutes 40 seconds West, a chord distance of 1172.90 feet and an arc length of 1175.33 feet to a point for corner;

THENCE North 22 degrees 07 minutes 18 seconds West for a distance of 229.66 feet to a point for corner;

THENCE North 15 degrees 31 minutes 26 seconds East for a distance of 897.27 feet to a point for corner;

THENCE North 56 degrees 00 minutes 43 seconds West for a distance of 522.03 feet to a point for corner;

THENCE North 00 degrees 17 minutes 14 seconds West for a distance of 1020.90 feet to a point for corner;

THENCE North 50 degrees 02 minutes 20 seconds East for a distance of 580.28 feet to a point for corner;

THENCE North 00 degrees 40 minutes 22 seconds West for a distance of 734.00 feet to a point for corner;

THENCE North 43 degrees 59 minutes 00 seconds West for a distance of 733.19 feet to a point for corner;

THENCE North 46 degrees 57 minutes 11 seconds West for a distance of 1764.06 feet to a point for corner;

THENCE North 78 degrees 58 minutes 22 seconds West for a distance of 1035.02 feet to a point for corner;

THENCE North 01 degrees 09 minutes 09 seconds West for a distance of 3089.05 feet to a point for corner in the Southeasterly line of a tract of land conveyed to Jeffrey Ralph Hughs and Sonja W. Hughs, per Deed recorded in Volume 1828, Page 260 of the Official Public Records of Kaufman County, Texas;

THENCE North 39 degrees 39 minutes 19 seconds East along the Southeasterly line of said Hughs tract, for a distance of 345.05 feet to a capped 5/8" inchiron rod found for corner at the most Easterly corner of same;

THENCE North 53 degrees 07 minutes 28 seconds West along the Northeasterly line of said Hughs tract, for a distance of 198.08 feet to a capped 5/8" inch iron rod found for corner at the most Easterly Northeast corner of same, said point also being the most Southerly corner of a tract of land conveyed to George Brian Holy, per Deed recorded in Volume 1194, Page 822 of the Deed Records of Kaufman County, Texas;

THENCE North 44 degrees 58 minutes 09 seconds East along the Southeasterly line of said Holy tract, and along the Southeasterly line of another tract of land conveyed to George Brian Holy, per Deed recorded in Volume 1131, Page 813 of the Deed Records of Kaufman County, Texas, for a distance of 497.28 feet to a point for corner;

THENCE along the Northeasterly line of said Holy tract recorded in Volume 1131, Page 813 as follows:

North 40 degrees 51 minutes 02 seconds West for a distance of 461.48 feet to a fence corner post for corner;

North 22 degrees 24 minutes 05 seconds West for a distance of 97.80 feet to a fence corner post for corner;

North 34 degrees 10 minutes 55 seconds East for a distance of 111.31 feet to a fence corner post for corner at the most Northerly Southeast corner of said Holy tract, said point also being in the Southwesterly line of a tract of land conveyed to D.P. Newton, et ux, per Deed recorded in Volume 616, Page 566 of the Deed Records of Kaufman County, Texas;

THENCE South 73 degrees 11 minutes 17 seconds East along the Southwesterly line of said Newton tract, for a distance of 633.21 feet to a wooden monument found for corner;

THENCE South 43 degrees 23 minutes 12 seconds East along the Southwest-erly line of said Newton tract, for a distance of 194.48 feet to a 3/8" inch iron rod found for corner at the most Southerly corner of same;

THENCE North 44 degrees 08 minutes 49 seconds East along the Southeasterly line of said Newton tract, passing a 3/8" iron rod found for the most Southerly Northeast corner of same and the most Southerly corner of the above cited Kathlena Kelly Sanders tract at a distance of 494.03 feet, and continuing along the Southeasterly line of said Sanders tract for a total distance of 683.75 feet to a 1/2" inch iron rod found for corner at the most Southerly Northeast corner of said Sanders tract;

THENCE North 45 degrees 18 minutes 32 seconds West along the Northeasterly line of said Sanders tract, for a distance of 297.17 feet to a point for corner; THENCE North 44 degrees 09 minutes 32 seconds East along the Southeasterly line of said Sanders tract, for a distance of 464.46 feet to the POINT OF BE-GINNING, and containing 822.1 acres of land.

Polo Ridge TIRZ No. 10 Current Land Use

Existing Uses and Conditions

The Property is currently located in Kaufman County and wholly within the City's ETJ. The Property is undeveloped, and there is no public infrastructure to support development. Development will require extensive public infrastructure that: (1) the City cannot provide; and (2) will not be provided solely through private investment in the foreseeable future. If the Property were to be developed today, it would be developed consistent with the terms of the Development Agreement. Maps of current land use and zoning are shown on the next two pages.

Current Property Ownership

There are four parcels within the TIRZ and details of the parcels are shown below.

The current taxable value of real property in the Zone is \$211,390. It is estimated that upon expiration of the term of the Zone, the total appraised value of taxable real property in the Zone will be more than \$366 million.



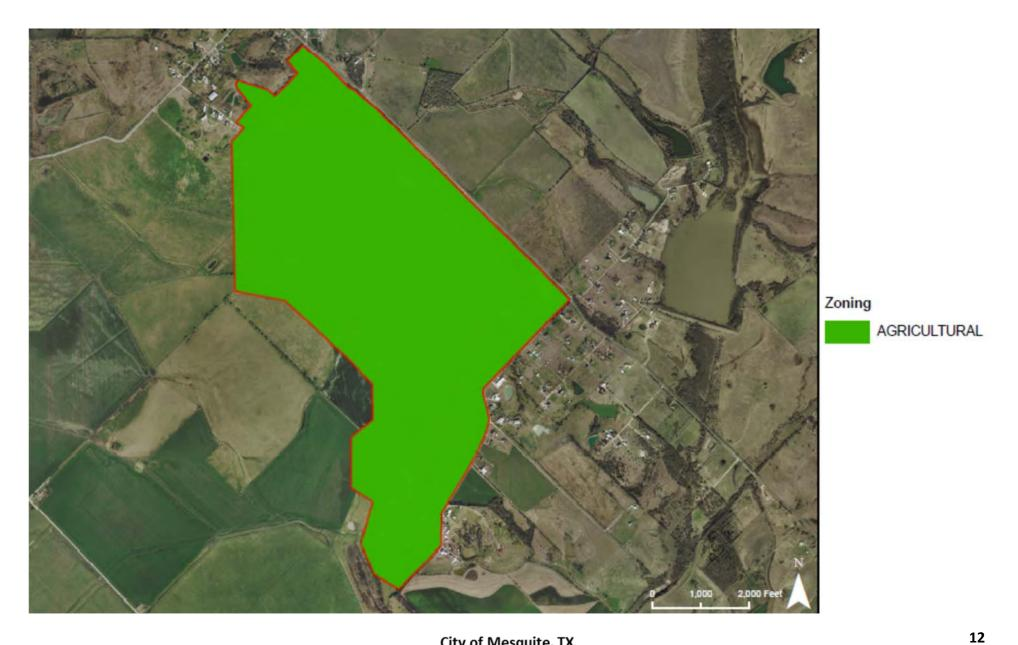
View of Polo Ridge ridgeline

Account	Owner	Legal Description	Situs	Acres	Exemptions	Imp	rovement	Land	ļ	lg. Market Value	Ag	Use Value	Tax	able Value
187225	BDMR DEVELOPMENT LLC	A NAIL	CO RD 2757 TX	933.054		\$	17,390	\$ -	\$	2,666,660	\$	125,960	\$	143,350
10425	BDMR DEVELOPMENT LLC	A NAIL	9879 FM RD 2757 TX	4.2		\$	29,970	\$ 11,030	\$	-	\$	-	\$	41,000
178352	DOUBLE R LAND CO	A NAIL	0 KELLY TX	1		\$	-	\$ 3,500	\$	-	\$	-	\$	3,500
10424	BDMR DEVELOPMENT LLC	A NAIL	9391 FM RD 2757 TX	0.5		\$	22,230	\$ 1,310	\$	-	\$	-	\$	23,540
				938.754		\$	69,590		\$	2,666,660			\$	211,390

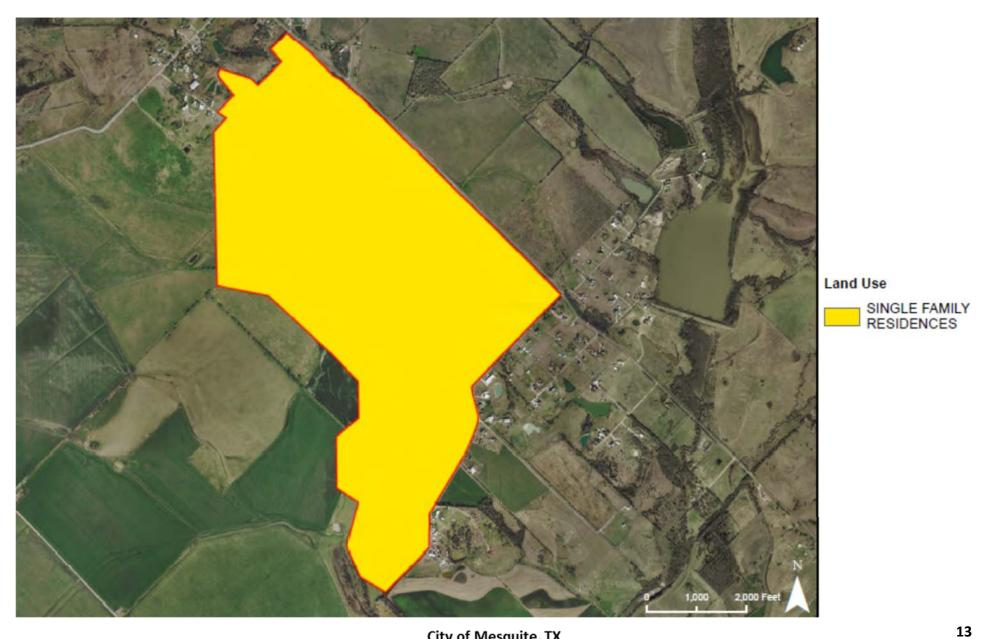
Polo Ridge TIRZ No. 10 **Current Land Use**



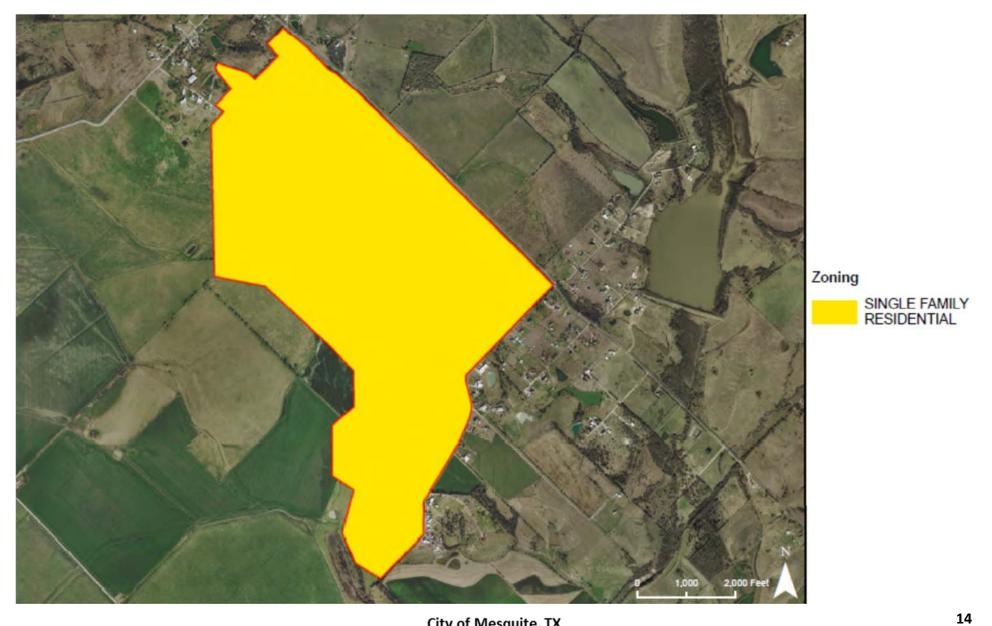
Polo Ridge TIRZ No. 10 **Current Zoning**



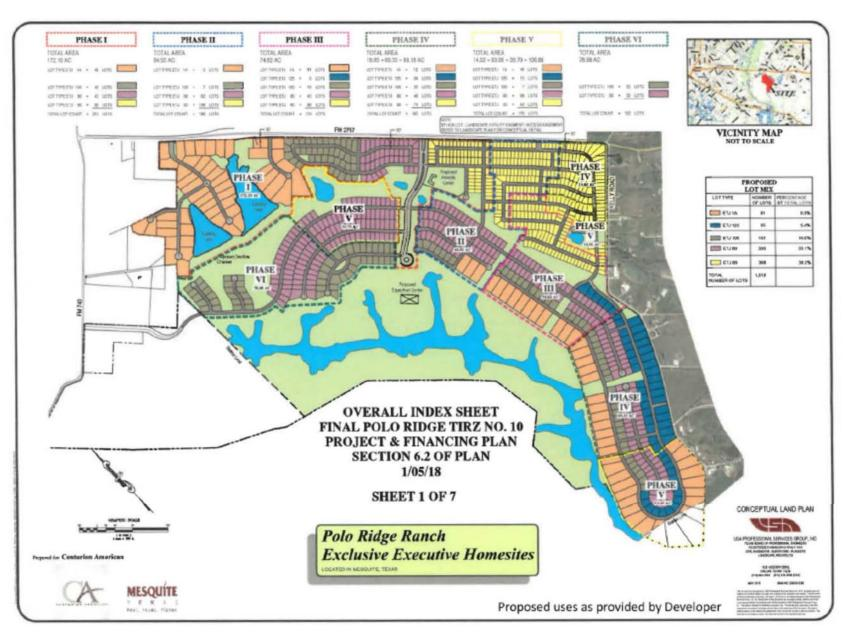
Polo Ridge TIRZ No. 10 **Future Land Use**



Polo Ridge TIRZ No. 10 **Future Zoning**



Polo Ridge TIRZ No. 10 Concept Plan



Polo Ridge TIRZ No. 10 Proposed Land Use

Proposed Uses

Currently, the property is zoned Agricultural and is vacant. Upon annexation, the 822.1-acre tract will be zoned Single-family Residential consistent with the Development Standards, Concept Plan, and applicable provisions outlined in the Development Agreement. The 1,012 lot residential development is expected to develop in six phases over the next 14 years.

Phase #1 consists of approximately 172.1 acres and is projected to include 201 single-family residential units. Future Phases #2—6 will consist of approximately 650 acres and is projected to include 811 residential units. The anticipated taxable value of homes located on 1-acre lots is \$475,000, and for the 125-foot width lots is \$447,000. Anticipated value of 100-foot lots is \$437,000, \$370,000 for 80-foot lots and \$285,000 for 60-foot lots. An illustration of a typical residential unit is depicted to the right.

The Property meets the eligibility requirements of the PID Act. The Property is undeveloped, and due to its size, location, and physical characteristics, development will not occur solely through private investment in the foreseeable future. The Property substantially impairs and arrests the sound growth of the City because it is predominately open, unproductive and undeveloped due to factors such as the lack of public infrastructure and other facilities and the need for economic incentives to attract development to the Zone for the purpose of providing long-term economic benefits including, but not limited to, increased real property tax base for all taxing units in the Zone. With the creation of the Zone and if the public works, public improvements, programs, and other projects are financed as contemplated by this Plan, the Developer envisions that the Property will be developed to take full advantage of the opportunity to bring to the City a master-planned development.

Proposed Changes to Ordinances, Codes, and Regulations

The Property is currently located in the ETJ of the City and is not subject to the City's zoning regulation, however the Development Agreement requires the Developer to file for voluntary annexation.



Oakdale Homes Celina, TX

The Stratford Model

3,133 sq.ft. (\$430,000)

Polo Ridge TIRZ No. 10 Proposed Residential Lot Mix

PHASE 1				
TOTAL AREA 172.10 AC				
LOT TYPE 1A	49 LOTS			
LOT TYPE 125	0 LOTS			
LOT TYPE 100	40 LOTS			
LOT TYPE 80	43 LOTS			
LOT TYPE 60	69 LOTS			
TOTAL LOT COUNT	201 LOTS			

PHASE 2					
TOTAL AREA 64.55 AC					
LOT TYPE 1A	3 LOTS				
LOT TYPE 125	0 LOTS				
LOT TYPE 100	7 LOTS				
LOT TYPE 80	62 LOTS				
LOT TYPE 60	108 LOTS				
TOTAL LOT COUNT	180 LOTS				

PHASE 3				
TOTAL AREA 74.82				
LOT TYPE 1A	11 LOTS			
LOT TYPE 125	6 LOTS			
LOT TYPE 100	16 LOTS			
LOT TYPE 80	43 LOTS			
LOT TYPE 60	98 LOTS			
TOTAL LOT COUNT	174 LOTS			

PHASE 4					
TOTAL AREA 89.18 AC					
LOT TYPE 1A 12 LOTS					
LOT TYPE 125	34 LOTS				
LOT TYPE 100	20 LOT3				
LOT TYPE 80	48 LOTS				
LOT TYPE 60	71 LOTS				
TOTAL LOT COUNT	185 LOTS				

PHASE 5					
TOTAL AREA 106.86 AC					
LOT TYPE 1A	16 LOTS				
LOT TYPE 125	15 LOTS				
LOT TYPE 100	7 LOTS				
LOT TYPE 80	90 LOTS				
LOT TYPE 60	42 LOTS				
TOTAL LOT COUNT	170 LOTS				

PHASE 6					
TOTAL AREA 78.68 AC					
LOT TYPE 1A	0 LOTS				
LOT TYPE 125	0 LOTS				
LOT TYPE 100	52 LOTS				
LOT TYPE 80	50 LOTS				
LOT TYPE 60	0 LOTS				
TOTAL LOT COUNT	102 LOTS				

Polo Ridge TIRZ No. 10 Estimated Non-Project Costs

Estimated Non-Project Costs	Amount
Water	\$ 2,263,582
Sanitary Sewer	1,653,596
Storm Drainage	2,589,609
Paving and Grading	5,896,801
Contingencies	1,314,715
Soft Costs	3,888,863
Erosion Control	210,340
Grading	9,914,295
Landscaping and Irrigation	314,701
Amenities and Other	1,500,000
Kelly Road (2,700 Linear Feet)	938,400
Contingency and District Formation	750,000
	\$ 31,234,902

Estimated Non-Project Costs

Non-project costs are private funds that will be spent by the Developer to construct public improvements within the TIRZ but will not be financed or reimbursed with TIRZ revenues. The list of non-project costs includes lot development costs, site amenities and other public improvement costs borne by the Developer. The total non-project costs are estimated at \$31,234,902.

Relocation of Displaced Persons

No persons will be displaced or relocated due to the implementation of this Project Plan.

Polo Ridge TIRZ No. 10 **Estimated Project Costs**

Estimated Project Costs		Amount	
Water	\$	3,636,840	
Sanitary Sewer		1,681,954	
Storm Drainage		627,396	
Paving and Grading		1,428,644	
Contingencies		345,545	
Soft Costs		942,172	
Erosion Control		50,960	
Grading		2,401,980	
Landscaping and Irrigation		76,244	
Pro Rata Fee Sanitary Sewer		1,800,000	
Interest		16,748,463	
	\$	29,740,198	

Estimated Time When Costs Are to Be Incurred 2018 (25%) 2019 (50%) 2020 (25%) Phase 1 3,835,042.96 7,670,085.93 3,835,042.96

Estimated Project Costs

The total estimated project costs include a portion of the water and sewer improvements, grading and paving of streets, drainage and other financing costs of issuing PID bonds, and are estimated at \$29,740,198 in 2017 dollars. Savings in one line item may be applied to a cost increase in another line item. TIRZ revenues placed in the TIRZ Fund and dedicated to offset or pay a portion of PID assessments are capped at \$29,740,198 per the Development Agreement.

Estimated Time When Costs Incurred

Administrative costs are built into the project costs. Project Costs will be incurred during the time intervals set forth in the Financial Analysis.

Polo Ridge TIRZ No. 10 Project Description

Categories of Authorized Public Improvements

The categories of authorized improvements proposed to be financed by the TIRZ are as follows: water improvements, sanitary sewer improvements, storm sewer and detention improvements, roadway improvements, erosion control and landscape improvements. All public improvements shall be designed and constructed in accordance with all applicable City standards and shall otherwise be inspected, approved, and accepted by the City. At the City's option, the public improvements may be expanded to include any other category of improvements authorized by the TIRZ Act. Authorized improvements are subject to change and shall be updated by the City consistent with the PID Service and Assessment Plan (SAP).

Roadway Improvements:

Consist of construction of perimeter road and thoroughfare improvements, including related paving, drainage, curbs, gutters, sidewalks, retaining walls, signage, and traffic control devices. All roadway projects will be designed and constructed in accordance with City standards and specifications and will be owned and operated by the City.

Water Distribution System Improvements:

Consist of construction and installation of water lines, mains, pipes, valves and appurtenances necessary for the water distribution system, as well as related testing, trench safety and erosion protection, necessary to service the Assessed Property. The water distribution system improvements will be designed and constructed in accordance with City standards and specifications and the water distribution system will be owned and maintained by the City.

Sanitary Sewer Collection System Improvements:

Consist of construction and installation of pipes, service lines, manholes, encasements and appurtenances necessary to provide sanitary sewer service to the Assessed Property. The sanitary sewer improvements will be designed and constructed in accordance with City standards and specifications and will be owned and operated by the City.

Storm Drainage Collection System Improvements:

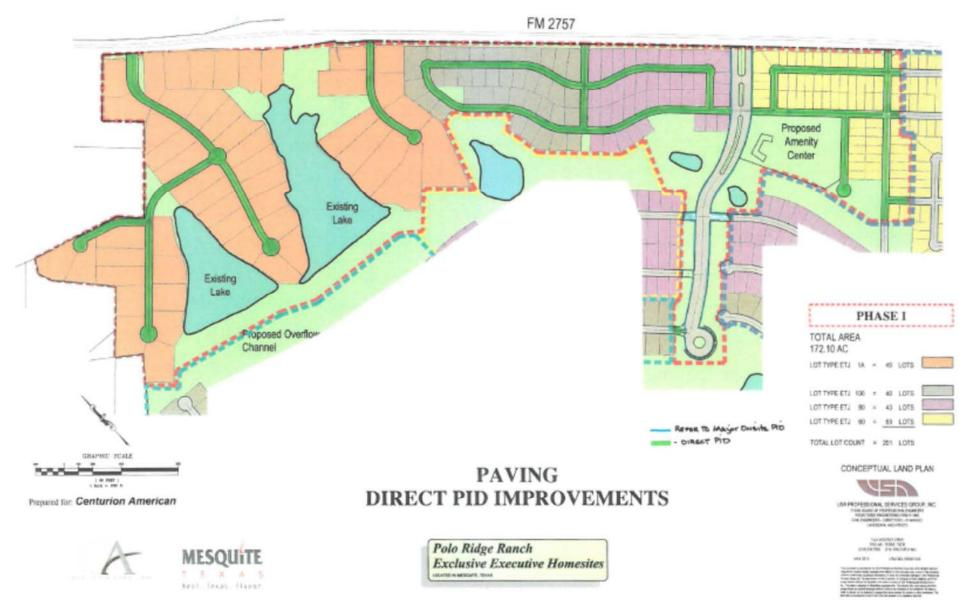
Consist of reinforced concrete pipes, reinforced concrete boxes, and multireinforced box culverts. The storm drainage collection system improvements will be designed and constructed in accordance with City standards and specifications and will be owned and operated by the City.

<u>Locations of Public Improvements</u>. The estimated locations of the proposed public improvements are shown on the following pages. These locations are provided for informational purposes only and may be revised from time to time without amending the this Plan.

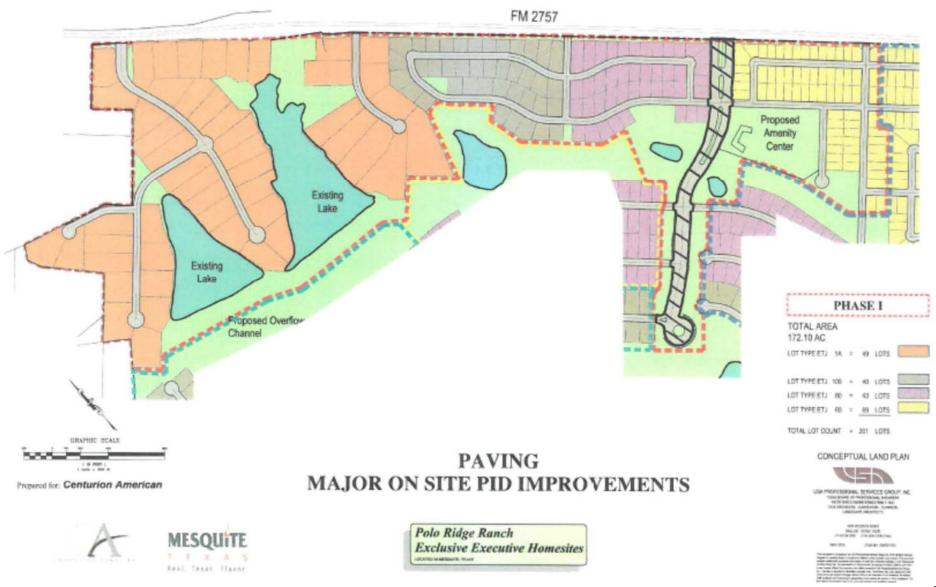


Southern view from FM 2757 overlooking lake

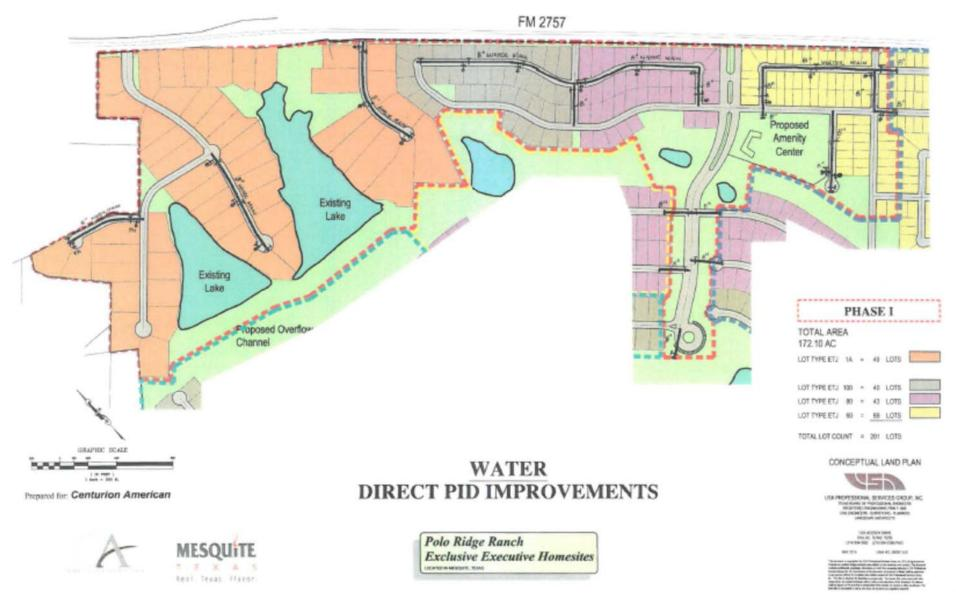
Polo Ridge TIRZ No. 10 Roadway Improvements



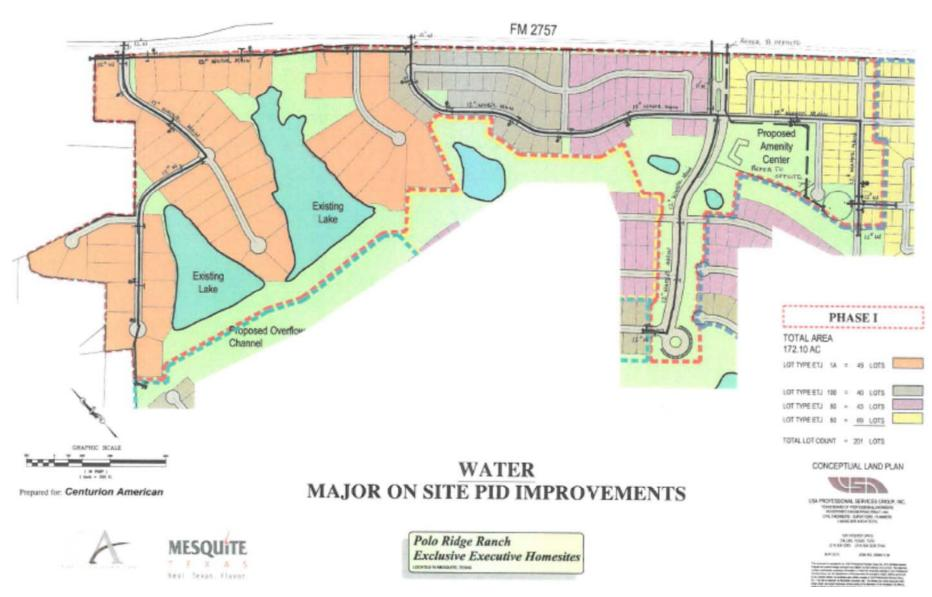
Polo Ridge TIRZ No. 10 Roadway Improvements



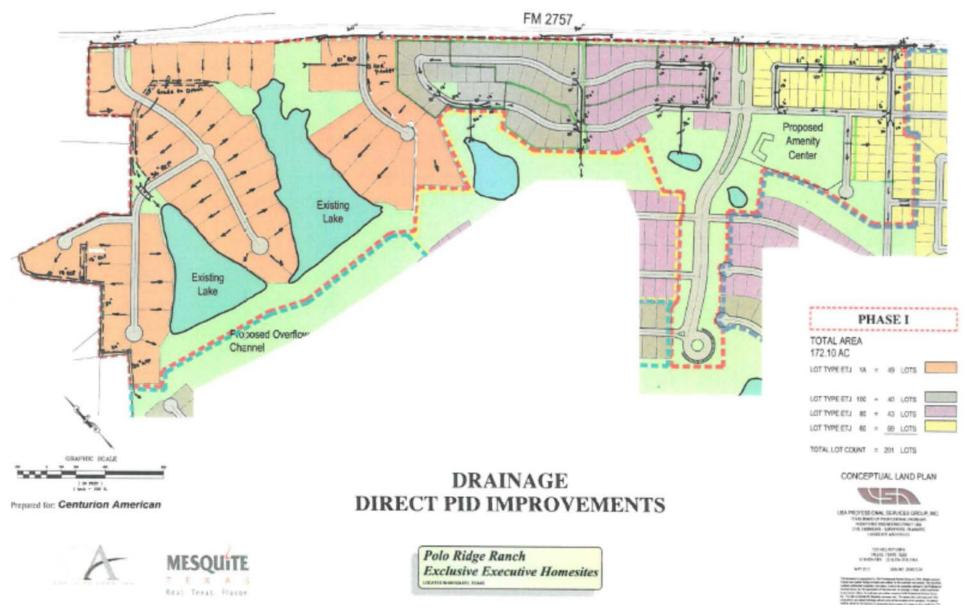
Polo Ridge TIRZ No. 10 Water and Sewer Improvements



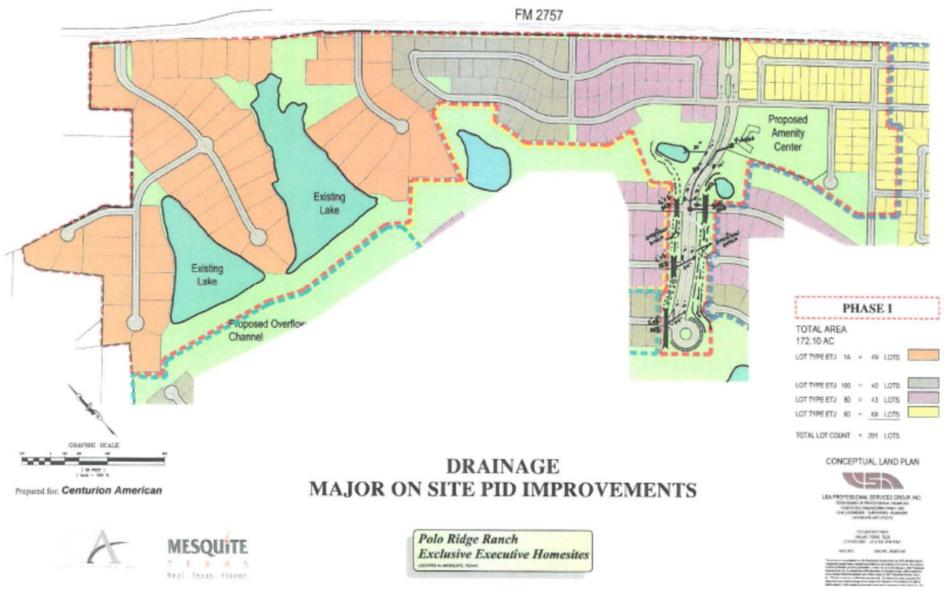
Polo Ridge TIRZ No. 10 Water and Sewer Improvements



Polo Ridge TIRZ No. 10 Drainage Improvements



Polo Ridge TIRZ No. 10 Drainage Improvements



Polo Ridge TIRZ No. 10 Financial Feasibility

Economic Feasibility Study

In January 2018, a taxable value analysis was developed by David Pettit Economic Development, LLC, as part of the preliminary project and financing plan to determine the economic feasibility of the project. The study examined the expected tax revenue the TIRZ would receive based on development assumptions. The Tables on Pages 32 and 33 summarize the anticipated development square footages, the anticipated taxable value per unit for residential development, and the anticipated taxable value per square foot for mixed use development.

The following pages also show the estimated captured appraised value of the Zone during each year of its existence and the net benefits of the Zone to each of the local taxing jurisdictions as well as the method of financing.

Based on the foregoing analysis, the feasibility of the Zone has been demonstrated.

To fund the improvements outlined in the Project Plan, the City will contribute 51 percent of its real property tax increment to reduce or offset the assessments to property owners.

Method of Financing

The City anticipates issuing special assessment revenue bonds secured by PID assessments to finance all or a portion of Project Costs, with any remaining costs of public improvements paid by the Developer.

In accordance with the Development Agreement, this TIRZ Project and Finance Plan, and the PID Service and Assessment Plan, TIRZ revenues will be collected annually at 51 percent of the ad valorem tax increment for a period of up to 31 years or until the amount of TIRZ revenue related to the PID and placed in the City's TIRZ Fund totals \$29,740,198, whichever occurs first.

Debt Service

It is not anticipated that the TIRZ will incur any bonded indebtedness.

Method of Financing

To fund the improvements outlined on the previous pages, it is anticipated that the City of Mesquite will contribute 51% of its real property increment.

REAL PROPERTY TAX		PARTICIPATION		
CITY OF MESQUITE	0.68700000	51.00%	0.3503700	
KAUFMAN COUNTY	0.48870000	0%	0.0000000	
KAUFMAN COUNTY R&B	0.10000000	0%	0.0000000	
FORNEY ISD	1.54000000	0%	0.0000000	
KAUFMAN ESD 6	0.03000000	0%	0.0000000	
	2.84570000		0.3503700	

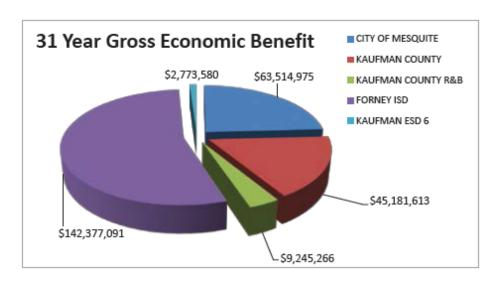
PERSONAL PROPERTY TAX		PARTICIPATION		
CITY OF MESQUITE	0.68700000	0%	0.0000000	
KAUFMAN COUNTY	0.48870000	0%	0.0000000	
KAUFMAN COUNTY R&B	0.10000000	0%	0.0000000	
FORNEY ISD	1.54000000	0%	0.0000000	
KAUFMAN ESD 6	0.03000000	0%	0.0000000	
	2.84570000		0.0000000	

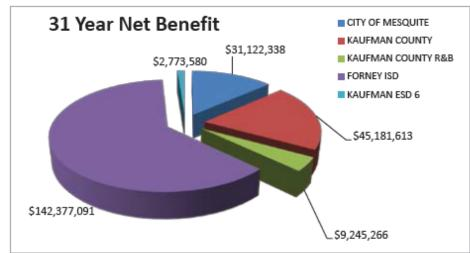
Taxing Unit Participation and Tax Increment Contribution
51% City Tax Increment or 0.3504 Tax Rate Equivalent

Polo Ridge TIRZ No. 10 Revenue Summary

TIF Revenue Summary

Taxing Jurisdictions	Total Taxes Generated	Participation	Net Benefit
CITY OF MESQUITE	\$63,514,975	\$29,740,198	\$31,122,338
KAUFMAN COUNTY	\$45,181,613	\$0	\$45,181,613
KAUFMAN COUNTY R&B	\$9,245,266	\$0	\$9,245,266
FORNEY ISD	\$142,377,091	\$0	\$142,377,091
KAUFMAN ESD 6	\$2,773,580	\$0	\$2,773,580
Total	\$263,092,524	\$32,392,637	\$230,699,887

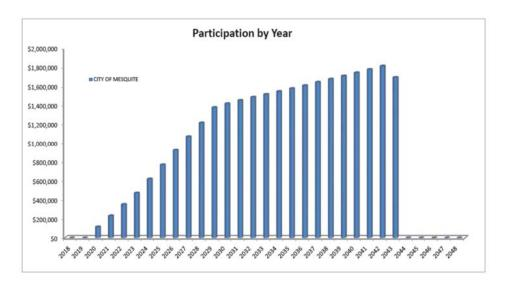


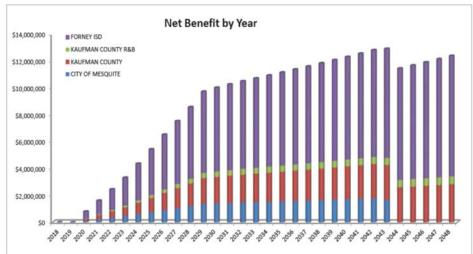


Polo Ridge TIRZ No. 10 Revenue Summary

TIF Revenue Summary

Taxing Jurisdictions	Total Taxes Generated	Participation	Net Benefit		
CITY OF MESQUITE	\$63,514,975	\$29,740,198	\$31,122,338		
KAUFMAN COUNTY	\$45,181,613	\$0	\$45,181,613		
KAUFMAN COUNTY R&B	\$9,245,266	\$0	\$9,245,266		
FORNEY ISD	\$142,377,091	\$0	\$142,377,091		
KAUFMAN ESD 6	\$2,773,580	\$0	\$2,773,580		
Total	\$263,092,524	\$32,392,637	\$230,699,887		





Polo Ridge TIRZ No. 10 Financial Feasibility Analysis Net Benefit Calculation Input

▶ INPUT

INFLATION RATE	2.00%
DISCOUNT RATE	6 000/

REAL PROPERTY TAX		PARTICIPATION				
CITY OF MESQUITE	0.68700000	51.00%	0.3503700			
KAUFMAN COUNTY	0.48870000	0.00%	0.0000000			
KAUFMAN COUNTY R&B	0.10000000	0.00%	0.0000000			
FORNEY ISD	1.54000000	0.00%	0.0000000			
KAUFMAN ESD 6	0.03000000	0.00%	0.0000000			
	2.84570000		0.3503700			

PERSONAL PROPERTY TAX		PARTICIPATION			
CITY OF MESQUITE	0.68700000	0%	0.0000000		
KAUFMAN COUNTY	0.48870000	0%	0.0000000		
KAUFMAN COUNTY R&B	0.10000000	0%	0.0000000		
FORNEY ISD	1.54000000	0%	0.0000000		
KAUFMAN ESD 6	0.03000000	0%	0.0000000		
	2.84570000		0.0000000		

Sales Tax Rate	0.0200000	0.00%	0.0000000

			DELIVERY	COMPLETION	#	REAL PROPERTY			
Tract		TYPE	YEAR	YEAR	UNITS	PER UNIT	TAX VALUE		
1	1 ACRE	SFR	2019	2031	95	\$ 475,000.00	\$ 45,125,000		
2	125' LOTS	SFR	2019	2026	55	\$ 446,875.00	\$ 24,578,125		
3	100' LOTS	SFR	2019	2028	142	\$ 437,500.00	\$ 62,125,000		
4	80' LOTS	SFR	2019	2028	336	\$ 370,000.00	\$ 124,320,000		
5	60' Lots	SFR	2019	2028	388	\$ 285,000.00	\$ 110,580,000		

TOTAL 1,016 366,728,125

Polo Ridge TIRZ No. 10 Financial Feasibility Analysis Net Benefit Calculation Output

OUTPUT

TOTAL TAX REVENUE		TOTAL	PROPERTY	
CITY OF MESQUITE	24.1%	\$ 81,909,382	=	\$ 81,909,382
KAUFMAN COUNTY				\$ 58,266,543
KAUFMAN COUNTY R&B				\$ 11,922,763
FORNEY ISD				\$ 183,610,551
KAUFMAN ESD 6				\$ 3,576,829
	100.0%	339,286,068		\$ 339,286,068
		100.0%		100.0%

TOTAL PARTICIPATION		TOTAL	PROPERTY	
CITY OF MESQUITE	100.0%	\$ 41,773,785	=	\$ 41,773,785
KAUFMAN COUNTY				\$ -
KAUFMAN COUNTY R&B				\$ -
FORNEY ISD				\$ -
KAUFMAN ESD 6				\$ -
	100.0%	\$ 41,773,785		\$ 41,773,785
	,	100.0%		100.0%

NET BENEFIT		TOTAL	PROPERTY	
CITY OF MESQUITE	100.0%	\$ 40,135,597	=	\$ 40,135,597
KAUFMAN COUNTY				\$ 58,266,543
KAUFMAN COUNTY R&B				\$ 11,922,763
FORNEY ISD				\$ 183,610,551
KAUFMAN ESD 6				\$ -
	100.0%	\$ 40,135,597		\$ 293,935,454

Polo Ridge TIRZ No. 10 Financial Feasibility Analysis Tax Revenue Net Benefit

TOTAL TAX REVENUE	Calendar Year		1	2	9	•	5		7		9	10	**	12	13
		2017	2019	2019	2000	2021	3922	2923	2924	2925	3926	3927	3920	3929	2030
Home Sale Schedule	Total														
1 ACRE	95	-	-						0	0	0	0	0	0	4
125' LOTS	55		-		*	*		15	15	15	10		-	-	-
199' LOTS 69' LOTS	142 336	-		10 35	10 35	10 35	10 35	10 35	10 35	10 35	10 35	10 25	52 21	-	
60' Lets	369	-	-	40	40	40	40	40	40	40	40	50	10	-	
	1,016		-	93	93	93	93	100	100	100	103	103	99	0	-
Taxable Value - Real Property															
1 ACRE		-	-	000,000,6	3,800,000	3,800,000	3,800,000	3,800,000	3,800,000	3,800,000	3,890,990	3,890,990	3,990,990	3,800,000	1,900,000
125' LOTS 100' LOTS				4,375,000	4,375,000	4,375,000	4,375,000	4,375,000	4,375,000	4,375,000	4,460,750	4,375,000	22,750,000		
89 LOTS	l			12,950,000	12,650,000	12,650,000	12,950,000	12,950,000	12,950,000	12,650,000	12,650,000	12,950,000	7,770,000		
60' Lots	l	-	-	11,400,000	11,400,000	11,400,000	11,400,000	11,400,000	11,400,000	11,400,000	11,400,000	14,250,000	5,130,000	-	-
Cumulative Taxable Value		-	-	32,525,000	65,700,500	99,539,510	134,055,300	175,954,531	210,711,947	282,314,311	304,554,347	346,000,434	392,390,843	404,030,059	414,019,433
REAL PROPERTY	Taxable Value			30,505,000	45,700,500	SR,53R,510	134,055,369	175,984,501	218,711,947	262,314,311	294,554,347	348,000,434	292,390,843	404,008,659	414,019,433 4
OTTY OF MESQUITE	'	-		223,447	451,362	663,635	920,990	1,200,076	1,502,551	1,802,099	2,092,200	2,377,160	2,695,725	2,775,746	2,844,314
KAUFMAN COUNTY KAUFMAN COUNTY RES				159,650	321,079 65,701	485,450 99,540	655,128 134,055	659,939 175,985	1,000,045	1,281,900	1,480,357	1,691,002	1,917,014	1,974,507	2,025,015
FORNEY ISD			-	500,005	1,011,788	1,532,900	2,054,452	2,709,854	3,300,104	4,039,640	4,690,137	5,329,715	6,942,919	6,222,195	6,375,899
KAUFMAN ESD 6				9,750	19,710	29,062	40,217	52,789	05,014	70,694	91,306	103,006	117,717	121,212	124,206
Total	I			925,564	1,849,429	2,832,596	2844843	5,007,423	4,223,886	7,464,670	8,668,793	9,845,700	11,168,268	11,497,728	11,781,751
SUMBMARY															
OTTY OF MESQUITE	'		-	223,447	451,362	003,035	920,980	1,200,076	1,502,551	1,002,099	2,092,200	2,377,160	2,695,725	2,775,746	2,844,314
KAUFMAN COUNTY KAUFMAN COUNTY RES			-	150,650	321,078 65,701	485,450 99,540	655,128 134,055	659,939 175,985	1,098,845	1,281,900	1,480,357	1,691,002	1,917,014	1,974,507	2,025,015
FORNEY ISD				500,885	1,011,789	1,532,600	2,054,452	2,709,854	3,300,104	4,039,640	4.690.137	5,329,715	6,042,019	6,222,195	6.375,899
KAUFMAN ESD 6				9,750	19,710	29,862	49,217	52,709	05,014	70,694	91,396	103,906	117,717	121,212	124,206
Total		-		925,564	1,869,639	2,822,596	3,814,812	5,607,423	4,223,896	7,464,678	8,668,703	9,845,703	11,165,265	11,497,720	11,781,751
PARTICIPATION															
REAL PROPERTY	Taxable Value	-		32,525,000	65,700,500	SR,53R,510	134,055,300	175,984,501	218,711,947	262,314,311	294,554,347	348,020,434	292,390,843	404,038,659	414,019,433 4
CITY OF MESQUITE	'	-		113,950	230,195	349,757	489,690	616,527	786,301	919,071	1,057,057	1,212,352	1,374,920	1,415,600	1,450,600
KALIFMAN COUNTY KALIFMAN COUNTY RED		-	-		-	-		-		-	-	-	-	-	
FORNEYISD										- :	- :				
KAUFMAN ESD 6				-	-		-	-		-	-	-	-	-	
Total	I	-		113,959	229,195	248,757	469,690	666,527	766,291	919,071	1,067,067	1,212,352	1,374,830	1,415,600	1,450,600
SUMBMARY															
CITY OF MESQUITE	•	-		113,950	230,195	349,757	489,690	616,527	786,301	919,071	1,057,057	1,212,352	1,374,920	1,415,630	1,450,600
KALIFMAN COUNTY KALIFMAN COUNTY RED			-		-		-	-	-	-		-	-	-	-
FORNEYISD											- :			- :	
KAUFMAN ESD 6				-	-	-	-	-	-	-	-	-	-	-	-
Total	ı			113,958	220,195	249,757	468,699	616,527	766,391	949,071	1,067,067	1,212,352	1,374,820	1,415,630	1,450,600
TOTAL TAX REVENUE - PA	RTICIPATION =	NET BENEFI	т												
SUMBINARY															
OTTY OF MESQUITE	ı			109,489	221,169	335,000	451,270	592,349	735,250	003,029	1,025,221	1,154,009	1,320,905	1,350,115	1,393,714
KAUFMAN COUNTY				150,650	321,079	485,450	655,128	059,939	1,099,845	1,201,900	1,400,357	1,691,002	1,917,014	1,974,557	2,023,313
KAUFMAN COUNTY REB				32,525	1,011,788	99,540	134,055	175,985	210,712	282,344	304,554	346,020	392,391	404,039	414,019
FORNIEY ISD KALIFMAN ESD 6				500,865 9,750	1,011,788	1,532,900	2,084,452 49,217	52,789	3,399,164	4,039,640 70,694	4,690,137	5,320,715	6,942,919	6,222,195	6,375,899
Total				811,606	1,629,444	2,463,639	3,345,122	4,290,896	5,457,585	4,545,600	7,589,636	0,634,352	9,791,445	10,092,090	10,331,151

Polo Ridge TIRZ No. 10 Financial Feasibility Analysis Tax Revenue Net Benefit

14	15	10	17	10	19	20	21	22	29	24	25	26	27	20	29	30	31	
2021	2602	2033	2034	2635	2026	2937	2039	2039	2049	2041	2042	2042	3944	2045	2945	2047	2940	
:	Total 95 55 142 336 363 1,010																	
1,425,000	-	:	:	1	:	:	1	:	:	1	:	0	:	0	:	5	2	
423,724,821	432,199,318	440,640,304	449,600,170	458,653,374	467,826,441	477,182,970	466,726,629	490,401,152	506,360,365	510,510,193	520,640,557	537,365,528	540,133,236	559,095,903	570,277,821	561,663,376	593,317,045	
423,724,821	432,189,218	440,040,004	449,680,170	450,053,374	407,826,441	477,180,970	400,720,029	495,451,162	506,360,385	510,510,193	526, 049,557	537,385,538	548, 133, 230	559,095,903	570,277,821	501,682,370	593,217,045	
2,910,990 2,070,743 425,725 6,525,962 127,117 12,857,937	2,909,209 2,112,158 432,199 0,055,869 139,690 12,289,096	3,028,593 2,154,401 440,543 6,768,967 132,263 12,545,679	5,059,165 2,197,499 440,980 6,924,767 134,696 12,785,979	3,150,949 2,241,439 458,653 7,063,262 137,596 13,061,899	3,213,906 2,200,206 467,826 7,204,527 140,346 12,312,837	3,278,247 2,331,043 477,183 7,348,618 143,155 13,578,196	3,343,612 2,376,633 486,727 7,496,590 146,016 12,850,700	3,410,688 2,420,206 490,461 7,645,602 140,928 141,127,795	3,478,902 2,474,730 506,300 7,796,412 151,917 14,410,301	3,540,490 2,524,224 510,518 7,954,380 154,585 14,690,559	3,619,450 2,574,709 526,649 8,113,468 158,065 14,992,579	3,691,639 2,620,233 537,360 6,275,737 101,210 15,282,380	3,765,675 2,678,727 548,133 8,441,252 164,440 15,696,229	3,840,989 2,732,302 550,098 8,910,077 167,729 16,910,192	3,917,609 2,780,948 570,278 8,782,278 171,083 58,229,366	3,996,165 2,642,667 561,667 6,957,924 174,505 16,552,964	4,076,088 2,899,540 893,317 9,137,082 177,895	81,909,302 53,300,543 11,922,763 1153,619,551 3,578,529 276,316,000
2,910,990 2,070,745 423,725 6,525,362 127,117 12,867,937	2,969,209 2,112,158 422,199 0,655,609 129,660 12,289,696	3,008,560 2,154,401 440,643 6,768,967 132,263 12,546,678	3,089,185 2,197,499 449,990 6,924,797 134,996 12,786,979	3,150,949 2,241,459 408,603 7,003,262 137,566 13,064,699	3,213,900 2,200,205 407,820 7,304,827 140,240 12,312,837	3,278,247 2,331,963 477,183 7,348,618 143,155 13,578,196	3,343,612 2,376,633 466,727 7,466,560 146,016 12,650,780	3,410,688 2,430,306 490,481 7,540,502 148,938 54,127,795	3,478,902 2,474,730 506,360 7,786,412 151,917 14,410,351	3,540,480 2,524,224 510,518 7,954,380 154,955 14,690,559	3,619,450 2,574,709 525,649 8,113,466 158,055 14,992,529	3,891,839 2,630,233 537,386 8,279,737 161,216 15,292,380	3,785,675 2,678,737 548,133 8,441,252 154,440 15,566,226	3,840,989 2,732,302 059,090 6,810,077 167,729 15,910,192	3,917,609 2,780,948 570,278 8,782,278 171,083 58,228,396	3,996,165 2,542,667 561,663 6,957,934 174,505 16,552,954	4,079,088 2,899,540 893,317 9,137,082 177,995	80068 81,999,382 58,286,543 11,922,783 183,619,551 3,576,829
423,724,821	432,100,218	440,040,004	449,660,170	450,653,374	467,826,441	477,180,970	400,720,029	495,481,162	506,390,385	510,510,193	526,040,557	537,385,528	548, 133, 230	559,095,903	570,277,821	501,683,370	593,317,045	
1,464,005	1,514,297	1,544,563	1,575,474	1,600,964	1,639,124	1,871,908	1,705,344	1,739,451	1,774,240	1,809,725	1,645,919	1,882,838	1,900,494	1,950,904	1,990,082	2,038,044		41,773,785
1,404,005	1,514,297	1,544,503	1,575,474	1,000,004	1,438,124	1,671,906	1,705,344	1,738,451	1,774,240	1,809,725	1,045,019	1,882,839	1,000,494	1,650,604	1,690,002	2,030,044	2,078,605	46,2723,705
1,464,005	1,514,397	1,544,563	1,575,474	1,606,904	1,630,124	1,871,908	1,705,344	1,738,451	1,774,240	1,839,725 - - - 1,809,725	1,845,919	1,802,636 - - - - 1,802,630	1,900,494	1,950,904 - - - - - - -	1,990,082	2,038,044 - - 2,038,044	2,074,805	80068 41,773,785 48,773,765
1,426,365 2,070,745 423,725 6,525,362 122,117 18,573,323	1,454,913 2,112,158 432,199 6,655,869 129,660 10,784,789	1,484,011 2,154,401 440,643 6,768,967 132,253 11,000,495	1,513,891 2,197,459 449,650 6,924,767 134,896 11,220,565	1,543,965 2,241,439 458,653 7,063,262 137,596 11,444,915	1,574,844 2,280,200 467,820 7,204,527 140,340 11,673,814	1,506,341 2,331,963 477,348,618 143,155 11,967,290	1,636,466 2,376,633 466,727 7,496,590 146,016 12,745,436	1,671,237 2,420,206 490,461 7,645,502 148,938 12,398,344	1,704,662 2,474,730 506,360 7,796,412 151,917 12,636,111	1,730,755 2,524,224 510,513 7,954,380 154,955 12,880,632	1,773,530 2,574,709 528,649 8,113,468 158,055 12,146,010	1,809,001 2,626,203 637,386 8,275,737 101,216 13,409,542	1,545,161 2,678,727 548,133 8,441,252 164,440 13,677,739	1,882,085 2,732,502 559,096 8,610,077 167,729 12,851,288	1,919,728 2,780,948 570,278 8,782,278 171,063 14,230,314	1,956,121 2,642,657 581,663 8,957,924 174,505 14,514,920	1,997,263 2,899,540 593,317 9,137,082 177,995	15065 49.135.597 50,395,543 11,922,763 163,619,551

Polo Ridge TIRZ No. 10 Revenue Projections All Taxing Jurisdictions

	BASE YEAR	1	2	3	4	5	6	7	8	9	10	- 11	12	13
REVENUE YEAR	2017	2018	2019	2020	2021	2022	2023	2024	2026	2028	2027	2028	2029	2030
BASE YEAR														
CITY OF MESQUITE KAUFMAN COUNTY	211,390 211,390	211,390	211,390 211,390	211,390	211,390	211,390 211,390	211,390 211,390	211,390	211,390 211,390	211,390 211,390	211,390 211,390	211,390 211,390	211,390	211,390 211,390
KAUFMAN COUNTY RAB	211,390	211,390	211,390	211,390	211,390	211,390	211,390	211,390 211,390	211,390	211,390	211,390	211,390	211,390	211,390
FORNEYISD	211,390	211,390	211,390	211,390	211,390	211,390	211,390	211,390	211,390	211,390	211,390	211,390	211,390	211,390
KAUFMAN ESD 6	211,390	211,390	211,390	211,390	211,390	211,390	211,390	211,390	211,390	211,390	211,390	211,390	211,390	211,390
TAXABLE VALUE														
CITY OF MESQUITE		211,390	215,618	219,930	224,329	228,815	233,392	238,059	242,821	247,677	252,631	257,683	262,837	268,094
KAUFMAN COUNTY KAUFMAN COUNTY R&B		211,390 211,390	215,618 215,618	219,930	224,329 224,329	228,815 228,815	233,392	238,059 238,059	242,821 242,821	247,677 247,677	252,631 252,631	257,683 257,683	262,837 262,837	268,094 268,094
FORNEYISD		211,390	215,618	219,930	224,329	228,815	233,392	238,059	242,821	247,677	252,631	257,683	262,837	268,094
KAUFMAN ESD 6		211,390	215,618	219,930	224,329	228,815	233,392	238,059	242,821	247,677	252,631	257,683	262,837	268,094
TAXABLE VALUE INCREMENT														
CITY OF MESQUITE		0	4,228	8,540	12,939	17,425	22,002	26,669	31,431	36,287	41,241	46,293	51,447	56,704
KAUFMAN COUNTY		0	4,228	8,540	12,939	17,425	22,002	26,669	31,431	36,287	41,241	46,293	51,447	56,704
KAUFMAN COUNTY R&B		0	4,228	8,540	12,939	17,425	22,002	26,669	31,431	36,287	41,241	46,293	51,447	56,704
FORNEY ISD KAUFMAN ESD 6		0	4,228	8,540 8,540	12,939	17,425 17,425	22,002	26,669 26,669	31,431	36,287 36,287	41,241	46,293 46,293	51,447 51,447	56,704 56,704
TOTO PRIVATE ESCOT			4,640	0,340	16,233	11,443	22,002	20,003	31,431	30,607	41,241	40,233	31,441	30,704
REVENUE A TAXABLE VALUE GROWTH														
CITY OF MESQUITE		0	29	59	89	120	151	183	216	249	293	318	353	390
KAUFMAN COUNTY		0	21	42	63	85	108	130	154	177	202	226	251	277
KAUFMAN COUNTY R&B		0	4	9	13	17	22	27	31	36	41	46	51	57
FORNEY ISO KALIFMAN ESD 6		0	65	132	199	268 5	339	411	484	559 11	635 12	713 14	792 15	873 17
Mulinian Edu 6			1	3	-				,	11	12	14	15	12
		0	120	243	388	486	828	769	894	1,033	1,174	1,317	1,484	1,814
#1: Polo Ridge														
REAL PROPERTY TAX		0	0	32.525.000	65.700.500	99.539.510	134.055.300	175.964.531	218,711,947	262.314.311	304.554.347	346.020.434	392,390,843	404 038 659
CITY OF MESQUITE				223,447	451,362	683,836	920,960	1,208,876	1,502,551	1,802,099	2,092,288	2,377,160	2,695,725	2,775,746
KAUFMAN COUNTY				158,950	321,078	486,450	655,128	859,939	1,068,845	1,281,930	1,488,357	1,691,002	1,917,614	1,974,537
KAUFMAN COUNTY R&B				32,525	65,701	99,540	134,055	175,965	218,712	262,314	304,554	346,020	392,391	404,039
FORNEYISO				500,885	1,011,788	1,532,908	2,064,452	2,709,854	3,368,164	4,039,640	4,690,137	5,328,715	6,042,819	6,222,195
KAUFMAN ESD 6				9,758	19,710	29,862	40,217	52,789	65,614	78,694	91,366	103,806	117,717	121,212
			0	925,684	1,869,639	2.832.588	3.814.812	5.007.423	6,223,888	7,484,678	8,666,703	9.848,703	11,166,266	11.497.728
REVENUE A, 1		0	120	925,807	1,870,007	2,833,092	3,816,438	6,008,182	8,224,780	7,486,711	8,867,877	9,848,021	11,167,730	11,489,342
Running Total		0	120	925,927	2,796,836	5,829,028	8,444,464	14,462,648	20,877,428	28,143,137	38,811,014	48,669,034	57,828,785	69,326,106
GRO\$8	322,470,488													
NET PRESENT VALUE @ 6%	108,914,984													
		2018	2019	2020	2021	2022	2023	2024	2025	2028	2027	2028	2029	2030
		7347	20.10		1000000	recountry.	Studene		92 to Tooling	2007-00-21	200000000	9750-0700	U 100 - 200	510-55107000
CITY OF MESQUITE				223,505 158,991	451,451 321,142	683,956 486,535	921,111	1,209,060	1,502,767	1,802,349	2,092,572	2,377,478 1,691,228	2,696,079	2,776,135
KAUFMAN COUNTY KAUFMAN COUNTY R&B				158,991 32,534	321,142 65,713	486,535 99,557	655,236 134,077	860,069 175,991	1,068,999	1,282,107 262,351	1,488,559	1,691,228	1,917,865	1,974,814 404,095
					201112	22,00								
FORNEYISD				501,017	1,011,987	1,533,177	2,064,790	2,710,264	3,368,648	4,040,199	4,690,772	5,329,428	6,043,611	6,223,069
			0	501,017 9,760 926,807	1,011,987 19,714 1,870,007	1,533,177 29,867 2,833,092	2,064,790 40,223 3,816,438	2,710,264 52,797 6,008,182	3,368,648 65,623 8,224,780	4,040,199 78,705 7,486,711	4,690,772 91,379 8,667,877	5,329,428 103,820 8,848,021	6,043,611 117,733 11,167,730	6,223,069 121,229 11,498,342

Polo Ridge TIRZ No. 10 Revenue Projections All Taxing Jurisdictions

14 2031	15 2032	16 2033	17 2034	18 2036	19 2036	20 2037	21 2038	22 2038	23 2040	24 2041	25 2042	26 2043	27 2044	28 2046	29 2048	30 2047	31 2048	TOTALS	
211,390 211,390	211,390 211,390	211,390 211,390	211,390 211,390	211,390 211,390	211,390 211,350	211,390 211,390	211,390 211,390	211,390 211,390	211,390 211,390	211,390 211,390	211,390 211,390	211,390 211,390	211,390 211,390	211,390 211,390	211,390 211,390	211,390 211,390	211,390 211,390		
211,390 211,390 211,390	211,390 211,390 211,390	211,390 211,390 211,390	211,390 211,390 211,390	211,390 211,390 211,390	211,390 211,390 211,390	211,390 211,390 211,390	211,390 211,390 211,390	211,390 211,390 211,390	211,390 211,390 211,390	211,390 211,390 211,390	211,390 211,390 211,390	211,390 211,390 211,390	211,390 211,390 211,390	211,390 211,390 211,390	211,390 211,390 211,390	211,390 211,390 211,390	211,390 211,390 211,390		
273,456 273,456 273,456	278,925 278,925 278,925	284,503 284,503 284,503	290,193 290,193 290,193	295,997 295,997 295,997	301,917 301,917 301,917	307,955 307,955 307,955	314,114 314,114 314,114	320,397 320,397 320,397	326,805 326,805 326,805	333,341 333,341 333,341	340,008 340,008 340,008	346,808 346,808 346,808	353,744 353,744 353,744	360,819 360,819 360,819	368,035 368,035 368,035	375,396 375,396 375,396	382,904 382,904 382,904		
273,456 273,456	278,925 278,925	284,503 284,503	290,193 290,193	295,997 295,997	301,917 301,917	307,955 307,955	314,114 314,114	320,397 320,397	326,805 326,805	333,341 333,341	340,008 340,008	346,808 346,808	353,744 353,744	360,819 360,819	368,035 368,035	375,396 375,396	382,904 382,904		
62,066 62,066 62,066 62,066 62,066	67,535 67,535 67,535 67,535 67,535	73,113 73,113 73,113 73,113 73,113	78,803 78,803 78,803 78,803 78,803	84,607 84,607 84,607 84,607	90,527 90,527 90,527 90,527 90,527	96,565 96,565 96,565 96,565 96,565	102,724 102,724 102,724 102,724 102,724	109,007 109,007 109,007 109,007 109,007	115,415 115,415 115,415 115,415 115,415	121,951 121,951 121,951 121,951 121,951	128,618 128,618 128,618 129,618 128,618	135,418 135,418 135,418 135,418 135,418	142,354 142,354 142,354 142,354 142,354	149,429 149,429 149,429 149,429 149,429	156,645 156,645 156,645 156,645 156,645	164,006 164,006 164,006 164,006 164,006	171,514 171,514 171,514 171,514 171,514		
1	W-10000	minutes.		0.00000000			2000000		(CONTRACT	200.00000		ACM/01*401	2018-00/1	220002			0000000		
425 303 62 956 19	464 330 68 1,040 20	502 357 73 1,126 22	541 385 79 1,214 24	581 413 85 1,303 25	622 442 91 1,394 27	663 472 97 1,487 29	706 502 103 1,582 31	749 533 109 1,679 33	793 564 115 1,777 35	838 596 122 1,878 37	884 629 129 1,981 39	930 662 135 2,085 41	978 696 142 2,192 43	1,027 730 149 2,301 45	1,076 766 157 2,412 47	1,127 801 154 2,526 49	1,178 838 172 2,641 51	0 0	CITY OF MEDQUITE KAUFMAN COUNTY KAUFMAN COUNTY RAB FORNEY ISD KAUFMAN ESD 5
1.768	1,822	2.081									-	-			-		_		-
	1,044	2,441	2,243	2,408	2,676	2,748	2,823	3,102	3,284	3,470	3,660	3,864	4,061	4,262	4,468	4,667	4,881	0	
414.019.433	423.724.821	432.199.318	440.843.304	2,408 449.660.170		467.826.441	477.182.970	3,102 486.726.629	3,284	3,470 506 390 385	3,660	3,864 526.848.557	4,061 537.385.528	4,262 548.133.238	4,468 559.095.903	4,667 570.277.821	4,881	0	
414.019.433 2,844,314 2,023,313 414,019	423.724.821 2,910,990 2,970,743 423,725	432,199,318 2,969,209 2,112,158 432,199	440.843.304 3,028,593 2,154,401 440,843	449.660.170 3,089,165 2,197,489 449,660	458.653.374 3,150,549 2,241,439 458,653	467.826.441 3,213,968 2,286,268 457,826	477.182.970 3,278,247 2,331,993 477,183	486.726.629 3,343,812 2,376,633 486,727	496.461.162 3,410,688 2,426,206 496,461	\$06.390.385 3,478,902 2,474,730 506,390	516.518.193 3,548,480 2,524,224 516,518	526.848.557 3,619,450 2,574,709 526,849	537.385.528 3,691,839 2,626,203 537,386	548.133.238 3,765,675 2,678,727 548,133	559.095.903 3,840,989 2,733,302 559,096	570.277.821 3,917,809 2,786,948 570,278	581.683.378 3,996,165 2,842,687 581,683	77,833,294 55,367,003 11,329,446 174,774,68	CITY OF MEDQUITE RAJEMAN COUNTY KAUFMAN COUNTY RAS ENDARY ISD
414.019.433 2,844.314 2,023,313 414,019 6,375,899 124,206	423.724.821 2,910,990 2,070,743 423,725 6,525,362 127,117	432.199.318 2,969,209 2,112,158 432,199 6,655,869 129,660	440,843,304 3,028,593 2,154,401 440,843 6,788,987 132,253	449.660.170 3,089,165 2,197,489 449,560 6,924,767 134,898	458.653.374 3,150,549 2,241,439 458,653 7,063,262 137,556	467.826.441 3,213,968 2,286,258 457,825 7,204,527 140,348	477.182.970 3,278,247 2,331,993 477,183 7,348,618 143,155	486.726.629 3,343,912 2,378,633 486,727 7,495,590 146,018	496.461.162 3,410,688 2,426,205 496,461 7,645,502 148,938	\$06 390 385 3,478,902 2,474,730 506,390 7,798,412 151,917	516.518.193 3,548,480 2,524,224 516,518 7,954,380 154,955	526.948.557 3,619,450 2,574,709 526,849 8,113,468 158,055	537.385.528 3,691,839 2,626,203 537,386 8,275,737 161,216	548.133.238 3,765,675 2,678,727 548,133 8,441,252 164,440	559.095.903 3,840,989 2,732,302 559,096 8,610,077 167,729	570 277.821 3,917,809 2,786,948 570,278 8,782,278 171,083	581.693.378 3,996,165 2,842,687 581,693 8,957,924 174,505	55,367,003 11,329,446 174,473,468 3,398,834	KAUFMAN COUNTY
414.019.433 2,844.314 2,022,313 414,019 6,375,899	423.724.821 2,910,990 2,070,743 423,725 6,525,362	432.199.318 2,969,209 2,112,158 432,199 6,655,869	440.543.304 3,028,593 2,154,401 440,543 6,788,987	449.660.170 3,089,165 2,197,489 449,660 6,924,767	458.653.374 3,150,549 2,241,439 458,653 7,063,262	467.826.441 3,213,968 2,286,268 457,825 7,204,527	477.182.970 3,278,247 2,331,993 477,183 7,348,618	486.726.629 3,343,912 2,376,633 486,727 7,495,590	496.461.162 3,410,688 2,426,205 496,461 7,645,502	\$06.390.385 3,478,902 2,474,730 506,350 7,798,412	516.518.193 3,548,480 2,524,224 516,518 7,954,380	526.848.557 3,619,450 2,574,709 526,849 8,113,468	537.385.528 3,691,839 2,626,203 537,396 8,275,737	548.133.238 3,765,675 2,678,727 548,133 8,441,252	559.095.903 3,840,989 2,732,302 559,096 8,610,077	570 277.821 3,917,809 2,786,948 570,278 8,782,278	\$81.693.378 3,996,165 2,842,697 581,683 8,957,924	55,367,003 11,329,446 174,473,468	KAUFMAN COUNTY KAUFMAN COUNTY R&S FORNEY ISD
414.019.433 2,844.314 2,023,313 414,019 6,375,899 124,206	423.724.821 2,910,990 2,070,743 423,725 6,525,362 127,117	432.199.318 2,969,209 2,112,158 432,199 6,655,869 129,660	440,843,304 3,028,593 2,154,401 440,843 6,788,987 132,253	449.560.170 3,089,165 2,197,489 449,560 6,924,767 134,898 12,786,878	458.653.374 3,150,549 2,241,439 458,653 7,063,262 137,556	467.826.441 3,213,968 2,286,258 457,825 7,204,527 140,348	477.182.970 3,278,247 2,331,993 477,183 7,348,618 143,155	486.726.629 3,343,912 2,378,633 486,727 7,495,590 146,018	496.461.162 3,410,688 2,426,205 496,461 7,645,502 148,938	\$06 390 385 3,478,902 2,474,730 506,390 7,798,412 151,917	516.518.193 3,548,480 2,524,224 516,518 7,954,380 154,955	526.948.557 3,619,450 2,574,709 526,849 8,113,468 158,055	537.385.528 3,691,839 2,626,203 537,386 8,275,737 161,216	548.133.238 3,765,675 2,678,727 548,133 8,441,252 164,440	559.095.903 3,840,989 2,732,302 559,096 8,610,077 167,729	570 277.821 3,917,809 2,786,948 570,278 8,782,278 171,083	581.693.378 3,996,165 2,842,687 581,693 8,957,924 174,505	55,367,003 11,329,446 174,473,468 3,398,834	KAUFMAN COUNTY KAUFMAN COUNTY R&S FORNEY ISD
414.019.423 2,844.314 2,023.313 414.019 6,375.899 124.206 11,781,761	423.724.821 2,910,990 2,070,743 423,725 6,525,362 127,117 12,067,887	432.199.318 2.969,209 2,112,158 432,199 6,655,869 129,660 12,298,096	440.843.304 3,028,593 2,154,401 440,843 6,788,987 132,253 12,646,678	449.560.170 3,089.165 2,197.489 449.660 5,524,767 134.898 12,796,878	458.553.374 3,150,549 2,241,439 458,553 7,063,262 137,596 13,061,889	467.826.441 3,213,968 2,286,268 467,825 7,204,527 140,348 13,312,937	477.182.970 3,278,247 2,331,953 477,183 7,348,618 143,155 13,678,188	485.725.529 3,343,812 2,379,633 485,727 7,495,590 146,018 13,869,780	496.461.162 3,410,688 2,426,205 496,461 7,545,502 148,938 14,127,796	506 350 385 3,478,502 2,474,730 506,350 7,798,412 151,517 14,410,361	\$16.518.193 3,548,480 2,534,224 516,518 7,554,380 154,955 14,898,668	526 848 557 3,619,450 2,574,709 526,849 8,113,468 158,055 14,892,629	\$37.385.528 3,691,839 2,625,203 537,386 8,275,737 161,216 16,282,380	548.123.238 3,765,675 2,678,727 548,133 8,441,252 164,440 16,698,228	559.095.903 3,840,989 2,732,302 559,035 8,510,077 167,729 16,810,192	3,917,809 2,795,948 570,278 8,782,278 171,083	581.683.378 3,996,165 2,442,687 581,683 5,557,934 174,505 18,662,884	55,367,003 11,329,446 174,473,468 3,398,834 322,402,646	KAUFMAN COUNTY KAUFMAN COUNTY R&S FORNEY ISD
414.019.433 2,844,314 2,023,313 414,019 6,375,899 124,206 11,781,761	423.724.821 2,910,990 2,070,743 423,725 6,535,362 127,117 12,067,837	432.199.318 2,969,209 2,112,158 432,199 1,655,869 129,660 12,269,066	440,843,304 3,028,593 2,154,401 440,843 6,788,987 132,253 12,646,978	449.560.170 3,089.165 2,197.489 449.660 5,524,767 134.898 12,796,878	458.553.374 3,150,549 2,241,439 458,553 7,063,262 137,596 13,061,889	467.826.441 3,213,968 2,286,268 467,825 7,204,527 140,348 13,312,937	477.182.970 3,278,247 2,331,953 477,183 7,348,618 143,155 13,678,188	485.725.529 3,343,812 2,379,633 485,727 7,495,590 146,018 13,869,780	496.461.162 3,410,688 2,426,205 496,461 7,545,502 148,938 14,127,796	\$06.390.385 3,478,902 2,474,730 \$56,390 7,798,412 151,917 14,410,361	\$16.518.193 3,548,480 2,534,224 516,518 7,554,380 154,955 14,898,668	526 848 557 3,619,450 2,574,709 526,849 8,113,468 158,055 14,892,629	\$37.385.528 3,691,839 2,625,203 537,386 8,275,737 161,216 16,282,380	548.123.238 3,765,675 2,678,727 548,133 8,441,252 164,440 16,698,228	559.095.903 3,840,989 2,732,302 559,035 8,510,077 167,729 16,810,192	570.277.821 3.917.809 2.765.948 570.278 8.782.278 171,083 18,228,388	581.683.378 3,996,165 2,442,687 581,683 5,557,934 174,505 18,662,884	55,367,003 11,329,446 174,473,468 3,398,834 322,402,646	KAUFMAN COUNTY KAUFMAN COUNTY R&S FORNEY ISD
414.019.433 2,844,314 2,023,313 414,019 6,375,899 124,206 11,781,761	423.724.821 2,910,990 2,070,743 423,725 6,535,362 127,117 12,067,837	432.199.318 2,969,209 2,112,158 432,199 1,655,869 129,660 12,269,066	440,843,304 3,028,593 2,154,401 440,843 6,788,987 132,253 12,646,978	449.560.170 3,089.165 2,197.489 449.660 5,524,767 134.898 12,796,878	458.553.374 3,150,549 2,241,439 458,553 7,063,262 137,596 13,061,889	467.826.441 3,213,968 2,286,268 467,826 7,204,527 140,348 13,312,937	477.182.970 3,278,247 2,331,953 477,183 7,348,618 143,155 13,678,188	485.725.529 3,343,812 2,379,633 485,727 7,495,590 146,018 13,869,780	496.461.162 3,410,688 2,426,205 496,461 7,545,502 148,938 14,127,796	\$06.390.385 3,478,902 2,474,730 \$56,390 7,798,412 151,917 14,410,361	\$16.518.193 3,548,480 2,534,224 516,518 7,554,380 154,955 14,898,668	526 848 557 3,619,450 2,574,709 526,849 8,113,468 158,055 14,892,629	\$37.385.528 3,691,839 2,625,203 537,386 8,275,737 161,216 16,282,380	548.123.238 3,765,675 2,678,727 548,133 8,441,252 164,440 16,698,228 16,602,480	559.095.903 3,840,989 2,732,302 559,035 8,510,077 167,729 16,810,192	570.277.821 3.917.809 2.765.948 570.278 8.782.278 171,083 18,228,388	581.683.378 3,996,165 2,442,687 581,683 5,557,934 174,505 18,662,884	55,367,003 11,329,446 174,473,468 3,398,834 322,402,646	KAUFMAN COUNTY KAUFMAN COUNTY R&S FORNEY ISD
414.019.423 2,844.314 2,023.313 414.019 6,375,899 124.206 11,781,761 11,783,617	423.724.821 2.910.990 2.070.743 423,725 6,525,362 127,117 12,067,837	432.199.318 2.969.209 2.112.158 432.199 6.655,869 129,660 12,268,068 12,301,177	440.843.304 3,028.593 2,154.401 440,843 6,788.987 132,253 12,646,078 12,647,829 118,917,880	449.650.170 3,089.165 2,197.489 449,560 6,534,767 134,898 12,796,879 12,796,387	458.653.374 3,150,949 2,241,439 458,643 7,063,362 137,596 13,064,476 143,870,642	467.826.441 3,213,968 2,266,268 457,826 7,204,527 140,348 13,312,837 13,516,886	477.182.970 3,278,247 2,331,993 477,183 7,348,518 143,155 13,678,188 15,682,119	486.725.529 3,343,812 2,379,633 486,727 7,495,590 146,018 13,869,780 13,869,780	496.461.162 3,410,688 2,426,205 496,461 7,645,502 148,938 14,127,796 14,137,080 198,763,807	3,478,902 2,474,730 556,390 7,798,412 151,917 14,410,361 14,413,822 213,167,428	\$16.518.193 3.548,480 2.534,234 516,518 7.954,380 154,955 14,098,668 14,702,218	\$26.848.557 3,619,450 2,674,709 526,949 8,113,468 158,055 14,892,629 14,898,583 242,868,090	537.385.528 3,691,839 2,626,203 537,386 8,275,737 161,216 16,282,380 16,286,431 268,182,481	548.133.238 3,765,675 2,678,727 548,133 8,441,252 164,440 16,688,228 16,607,480 273,784,841	559.095.903 3,840.989 2,733.302 559.095 8,510,077 167,729 16,810,192 16,914.660 288,678,691	570.277.821 3,917.809 2,796.948 570.278 8,762.278 171,083 18,228,398 16,233,083	3,996,165 2,842,687 591,693 8,957,934 174,505 18,667,846 18,667,846	55,367,003 11,329,446 174,473,468 3,398,834 322,402,646	KAUFMAN COUNTY KAUFMAN COUNTY R&S FORNEY ISD

Polo Ridge TIRZ No. 10 TIRZ Increment Revenue

REVENUE YEAR		BASE YEAR 2017	1 2018	2019	2020	2021	5 2022	6 2023	7 2024	8 2026	9 2026	10 2027	11 2028	12 2028	13 2030	14 2031
BASE YEAR																
DAGE TOWN	CITY OF MESQUITE	211,390	211,390	211,390	211,390	211,390	211,390	211,390	211,390	211,390	211,390	211,390	211,390	211,390	211,390	211,390
	KAUFMAN COUNTY KAUFMAN COUNTY R&B	211,390 211,390														
	FORNEYISD	211,390	211,390	211,390	211,390	211,390	211,390	211,390	211,390	211,390	211,390	211,390	211,390	211,390	211,390	211,390
	KAUFMAN ESD 6	211,390	211,390	211,390	211,390	211,390	211,390	211,390	211,390	211,390	211,390	211,390	211,390	211,390	211,390	211,390
TAXABLE VALUE																
	CITY OF MESQUITE		211,390	215,618	219,930	224,329	228,815	233,392	238,059	242,821	247,677	252,631	257,683	262,837	268,094	273,456
	KAUFMAN COUNTY KAUFMAN COUNTY R&B		211,390 211,390	215,618 215,618	219,930 219,930	224,329 224,329	228,815 228,815	233,392	238,059 238,059	242,821 242,821	247,677 247,677	252,631 252,631	257,683 257,683	262,837 262,837	268,094 268,094	273,456 273,456
	FORNEYISD		211,390	215,618	219,930	224,329	228,815	233,392	238,059	242,821	247,677	252,631	257,683	262,837	268,094	273,456
	KAUFMAN ESD 6		211,390	215,618	219,930	224,329	228,815	233,392	238,059	242,821	247,677	252,631	257,683	262,837	268,094	273,456
TAXABLE VALUE INCO	PEMENT															
TANABLE PALSE IFO	CITY OF MESQUITE		0	4,228	8,540	12,939	17,425	22,002	26,669	31,431	36,287	41,241	46,293	51,447	56,704	62,066
	KAUFMAN COUNTY		0	4,228	8,540	12,939	17,425	22,002	26,669	31,431	36,287	41,241	46,293	51,447	56,704	62,066
	KAUFMAN COUNTY R&B FORNEY ISO		0	4,228	8,540 8,540	12,939	17,425 17,425	22,002	26,669 26,669	31,431 31,431	36,287 36,287	41,241	46,293 46,293	51,447 51,447	56,704 56,704	62,066 62,066
	KAUFMAN ESD 6		ő	4,228	8,540	12,939	17,425	22,002	26,669	31,431	36,287	41,241	46,293	51,447	56,704	62,066
Maria attack and a																
REVENUE A TAXABLE VALUE GRO	WTH															
	CITY OF MESQUITE		0	0	0	0	0	0	0	0	0	0	0	0	0	0
	KAUFMAN COUNTY		0	0	0	0	0	0	0	0	0	0	0	0	0	0
	KAUFMAN COUNTY R&B FORNEY ISD		0	0	0	0	0		0	0	0	0	0	0	0	0
	KAUFMAN ESD 6		ō	0	ő	ő	ō	ō	ŏ	ō	ō	ő	ō	ō	ō	ō
#1: Polo Ridge	REAL PROPERTY TAX		0	0	32,525,000	65,700,500	99.539.510	124 055 300	175.964.531	218.711.947	262.314.311	304 554 347	346.020.434	392.390.843	404.038.659	414.019.433
			-								7,000,000					
	CITY OF MESQUITE				113,958	230,195	348,757	469,690	616,527	766,301	919,071	1,067,067	1,212,352	1,374,820	1,415,630	1,450,600
	KAUFMAN COUNTY KAUFMAN COUNTY R&B				0	0	0	0	0	0	0	0	0	0	0	0
	FORNEYISO				ō	0	0	ō	ō	0	ō	0	0	0	0	0
	KAUFMAN ESD 6				0	0	0	0	0	0	0	0	0	0	0	0
			0	0	113,968	230,196	348,767	489,890	616,627	768,301	919,071	1.067.067	1,212,362	1,374,820	1,416,630	1,460,600
								- Lindon								
REVENUE A, 1			0	0	113,968	230,196	348,767	489,690	618,627	768,301	919,071	1,087,087	1,212,362	1,374,820	1,416,830	1,460,600
Running Total			0	0	113.968	344,163	692,909	1.162.699	1,779,128	2.645.427	3.464.497	4.631.685	6.743.916	7.118.736	8.634.366	9 984 988
																- Andrewson and American
GROSS		29,740,198														
NET PRESENT VALUE	@ 6%	12,891,736														
1,000				****			****					****				****
			2018	2019	2020	2021	2022	2023	2024	2026	2028	2027	2028	2029	2030	2051
	CITY OF MESQUITE		0	0	113,958	230,195	348,757	469,690	616,527	766,301	919,071	1,067,067	1,212,352	1,374,820	1,415,630	1,450,600
	KAUFMAN COUNTY KAUFMAN COUNTY R&B				0	0	0	0	0	0	0	0	0	0	0	0
	FORNEYISO	0	0	0	ő	ő	ö	ő	ŭ	0	0	0	0	ü	ő	ő
	KAUFMAN ESD 6	0	0	0	0		0	0	0	0	0	0	0		0	0
		0	0	0	113,968	230,186	348,767	469,690	818,527	786,301	919,071	1,087,087	1,212,362	1,374,820	1,416,630	1,460,800

Polo Ridge TIRZ No. 10 TIRZ Increment Revenue

	TOTALE	31 2048	30 2047	29 2048	28 2045	27 2044	26 2043	25 2042	24 2041	23 2040	22 2039	21 2038	20 2037	19 2036	18 2036	17 2084	16 2033	15 2932
		211,390 211,390 211,390 211,390 211,390	211,390 211,390 211,390 211,390															
		382,904 382,904 382,904 382,904 382,904	375,396 375,396 375,396 375,396 375,396	368,035 368,035 368,035 368,035	360,819 360,819 360,819 360,819 360,819	353,744 353,744 353,744 353,744 353,744	345,808 345,808 345,808 345,808 345,808	340,008 340,008 340,008 340,008 340,008	333,341 333,341 333,341 333,341 333,341	326,805 326,805 326,805 326,805 326,805	320,397 320,397 320,397 320,397 320,397	314,114 314,114 314,114 314,114 314,114	307,955 307,965 307,956 307,955 307,955	301,917 301,917 301,917 301,917 301,917	295,997 295,997 295,997 295,997 295,997	290,193 290,193 290,193 290,193 290,193	284,503 284,503 284,503 284,503 284,503	278,925 278,925 278,925 278,925 278,925
		171,514 171,514 171,514 171,514 171,514	164,006 164,006 164,006 164,006 164,006	156,645 156,645 156,645 156,645	149,429 149,429 149,429 149,429 149,429	142,354 142,354 142,354 142,354 142,354	135,418 135,418 135,418 135,418 135,418	128,618 128,618 128,618 128,618 128,618	121,951 121,951 121,951 121,951 121,951	115,415 115,415 115,415 115,415 115,415	109,007 109,007 109,007 109,007 109,007	102,724 102,724 102,724 102,724 102,724	96,565 96,565 96,565 96,565 96,565	90,527 90,527 90,527 90,527 90,527	84,607 84,607 84,607 84,607	78,803 78,803 78,803 78,803 78,803	73,113 73,113 73,113 73,113 73,113	67,535 67,535 67,535 67,535 67,535
CITY OF MESQUITE KAUFMAN COUNTY KAUFMAN COUNTY R&S FORNEY ISO KAUFMAN ESD 6	0 0 0 0	0 0 0	0 0 0	0 0 0	0 0 0	0 0	000000000000000000000000000000000000000	0 0 0	0 0	0 0 0	0 0 0 0	0 0 0	0 0 0 0 0	0 0 0	0 0 0	D D D	0 0 0	0 0 0
	.0	0				0	0			0				0	0	.0		0
		581,683,378	570.277.821	559.095.903	548.133.238	537.385.528	526.848.557	516,518,193	506.390.385	496.461.162	486,726,629	477.182.970	467.826,441	458.653.374	449.660.170	440.843.304	432,199,318	423.724.821
CITY OF MESQUITE KAUFMAN COUNTY KAUFMAN COUNTY RAB FORNEY ISD KAUFMAN ESD 6	29,740,198 0 0 0 0	0 0 0	0 0	0	0 0	0 0	1,689,500 0 0	1,809,725 0 0 0	1,774,240 0 0	1,739,451 0 0	1,705,344 0 0 0	1,671,906 0 0	1,639,124 0 0	1,606,984 0 0	1,575,474 0 0	1,544,583 0 0	1,514,297 0 0	1,484,605 0 0
	29,740,198						0	0	0	0	0	0	0	0	0	0	0	0
				0		0	1,889,600	1,809,725	1,774,240	1,738,461	1,706,344	1,871,908		0				
	28,740,198	0	0	0	0	0	-	- 3		-	150		0	1,608,984	0	0	0	0
	28,740,198	29,740,188	0 29,740,198	0 0 29,740,198	0 0 29,740,198	0 0 29,740,198	1,889,600	1,809,725	1,774,240	1,738,461	1,706,844	1,871,908	1,639,124	1,608,984	1,676,474	1,644,683	1,614,297	1,484,606
	28,749,198						1,889,600	1,809,725	1,774,240	1,738,451	1,706,344	1,871,908	1,639,124	1,608,984	1,676,474	1,644,683	1,614,297	1,484,606

Polo Ridge TIRZ No. 10 TIRZ Revenue Summary

_	_														_		_			
																City Dollars		TIRZ D		
	TIRZ	Year	Cumulative	Cumulative	Pri	The state of the s	Gro	ss Ad Valorem				otential TIRZ		Actual TIRZ	AV	Tax Retained by		Annual TIRZ	c	umulative TIR
ear	Year	Total	Developed	Valuation		Rate		Revenue		er Capita	_	ontribution		Contribution	_	City	-	Revenue	_	Revenue
2017	0	0		-	5	0.6870			5		5		5	•	S		5	100000000	5	
018	1	92	92	32,691,000	5	0.6870	5	224,587	5		5	114,539	5	114,539	5	110,048	5	114,539	5	114,
019	2	92	184	66,689,640	5	0.7340	\$	489,502	5		5	249,646	5	249,646	5	239,856	5	249,646	5	364,
2020	3	92	276	102,035,149	5	0.7340	1500	748,938	5		\$		5	381,958	S	366,980	5	381,958	5	746,1
2021	4	92	368	138,767,803	5	0.7340	5	1,018,556	\$		5		5	519,463	S	499,092	S	519,463	5	1,265,6
2022	5	108	476	184,854,179	5	0.7340	5	1,356,830	\$	848	S	691,983		691,983	5	664,847	5	691,983	5	1,957,5
2023	6	108	584	232,728,502	\$		17,57	1,708,227	\$		5	The second secon	5	871,196	S	837,031	5	871,196	5	2,828,7
2024	7	108	692	282,443,857	5	0.7340	S	2,073,138	5		\$		\$	1,057,300	S	1,015,838	5	1,057,300	5	3,886,0
2025	8	103	795	331,436,809	5	0.7340	-	2,432,746	\$		5		\$	1,240,701	5	1,192,046	5	1,240,701	5	5,126,7
2026	9	103	898	380,341,945	\$	0.7340	\$	2,791,710	\$		5	110000000000000000000000000000000000000	\$	1,423,772	S	1,367,938	5	1,423,772	5	6,550,
2027	10	99	997	436,038,113	5		5	3,200,520	5		5		5	1,632,265	5	1,568,255	5	1,632,265	s	8,182,
2028	11	8		449,483,698	5		5	3,299,210	\$		5		\$	1,682,597	S	1,616,613	5	1,682,597	S	9,865,
2029	12	4		460,883,031	\$		\$	3,382,881	5		\$	1,725,270	\$	1,725,270	S	1,657,612	5	1,725,270	5	11,590,6
2030	13	3		471,944,081	5	0.7340		3,464,070	\$		5	1,766,675	\$	1,766,675	5	1,697,394	5	1,766,675	5	13,357,3
2031	14	0		481,382,963	5	0.7340		3,533,351	\$	1,014		1,802,009	\$	1,802,009	5	1,731,342	5	1,802,009	S	15,159,
2032	15	0		491,010,622	5	0.7340	100	3,604,018	\$	1,034		1,838,049	5	1,838,049	S	1,765,969	5	1,838,049	5	16,997,4
2033	16	0	1,012	500,830,835	5	0.7340	5	3,676,098	\$		5		\$	1,874,810	5	1,801,288	5	1,874,810	5	18,872,2
2034	17	0	1,012	510,847,452	\$	0.7340	5	3,749,620	\$	1,076	\$		\$	1,912,306	5	1,837,314	5	1,912,306	S	20,784,5
2035	18	0		521,064,401	\$	0.7340	-	3,824,613	\$	1,097	5	1,950,552		1,950,552	5	1,874,060	5	1,950,552	5	22,735,0
2036	19	0	1,012	531,485,689	\$	0.7340	\$	3,901,105	\$		5	1,989,564	\$	1,989,564	5	1,911,541	5	1,989,564	S	24,724,6
2037	20	0	1,012	542,115,402	\$	0.7340	\$	3,979,127	\$	1,141	5	2,029,355	\$	2,029,355	5	1,949,772	5	2,029,355	S	26,754,0
2038	21	0	1,012	552,957,710	\$		\$	4,058,710	\$	1,164	5	2,069,942	\$	2,069,942	S	1,988,768	5	2,069,942	5	28,823,9
2039	22	0	1,012	564,016,865	5	0.7340	\$	4,139,884	\$	1,188	5	2,111,341	\$	916,244	5	3,223,640	5	916,244	5	29,740,
2040	23	0	1,012	575,297,202	\$	0.7340	5	4,222,681	\$	1,211	5	2,153,568	\$	-	5	4,222,681	5	-	5	29,740,1
2041	24	0	1,012	586,803,146	5	0.7340	5	4,307,135	5	1,236	5	2,196,639	\$	-	5	4,307,135	5	-	5	29,740,
2042	25	0	1,012	598,539,209	5	0.7340	5	4,393,278	5	1,260	5	2,240,572	\$	-	5	4,393,278	5	(*)	\$	29,740,
2043	26	0	1,012	610,509,993	\$	0.7340	5	4,481,143	5	1,285	5	2,285,383	\$	1.0	S	4,481,143	5	-	5	29,740,
2044	27	0	1,012	622,720,193	\$	0.7340	5	4,570,766	5	1,311	5	2,331,091	\$	-	5	4,570,766	5	7 * 1	\$	29,740,
2045	28	0	1,012	635,174,597	\$	0.7340	\$	4,662,182	\$	1,337	\$	2,377,713	\$		5	4,662,182	5	*	5	29,740,
2046	29	0	1,012	647,878,089	5	0.7340	5	4,755,425	5	1,364	5	2,425,267	\$	-	5	4,755,425	5	-	5	29,740,
2047	30	0	1,012	660,835,650	5	0.7340	5	4,850,534	5	1,391	5	2,473,772	5		5	4,850,534	5		5	29,740,

38

16-17 GF Budget: \$ 109,805,171

142,950

768

102%

2.99

102% 51%

0.37

0.7340

29,740,198

Population:

Cost per Capita: \$

People per unit:

Cost per Capita Increase/Year:

City Tax Rate (Beginning 2019):

Home Value Increase/Year:

TIRZ Contribution (%): TIRZ Contribution (\$): \$

Max TIRZ Contribution: \$

Polo Ridge TIRZ No. 10 Designation Ordinance No. 4525

ORDINANCE NO. 4525

AN ORDINANCE OF THE CITY OF MESOUITE, TEXAS, DESIGNATING A CONTIGUOUS GEOGRAPHIC AREA CONSISTING OF APPROXIMATELY 822.1 ACRES OF LAND GENERALLY LOCATED SOUTH OF FM 740, WEST OF FM 2757 AND NORTH OF KELLY ROAD IN KAUFMAN COUNTY, TEXAS, LOCATED WITHIN THE EXTRATERRITORIAL JURISDICTION OF THE CITY OF MESQUITE AS A REINVESTMENT ZONE PURSUANT TO CHAPTER 311 OF THE TEXAS TAX CODE, TO BE KNOWN AS REINVESTMENT ZONE NUMBER TEN, CITY OF MESQUITE, TEXAS (POLO RIDGE): DESCRIBING THE BOUNDARIES OF THE ZONE; CREATING A BOARD OF DIRECTORS FOR THE ZONE; ESTABLISHING A TAX INCREMENT FUND FOR THE ZONE; CONTAINING FINDINGS RELATED TO THE CREATION OF THE ZONE; PROVIDING A DATE FOR THE TERMINATION OF THE ZONE; PROVIDING THAT THE ZONE TAKE EFFECT IMMEDIATELY UPON PASSAGE OF THE ORDINANCE; PROVIDING A SEVERABILITY CLAUSE; AND PROVIDING AN EFFECTIVE DATE.

WHEREAS, the City of Mesquite, Texas (the "City"), pursuant to Chapter 311 of the Texas Tax Code, as amended (the "Act"), may designate a geographic area within the corporate limits of the City or within the extraterritorial jurisdiction (the "ETJ") of the City, or in both, as a tax increment reinvestment zone if the area satisfies the requirements of the Act; and

WHEREAS, the Act provides that the governing body of a municipality by ordinance may designate a contiguous or noncontiguous geographic area that is in the corporate limits of the municipality or within the ETJ of the municipality to be a reinvestment zone if the governing body determines that development or redevelopment would not occur solely through private investment in the reasonably foresecable future; and

WHEREAS, the City Council of the City (the "City Council") desires for the City to consider the creation of a tax increment reinvestment zone with the boundaries described in the metes and bounds attached hereto as *Exhibit A* and more generally depicted in *Exhibit B* attached hereto (the "Zone"); and

WHEREAS, pursuant to and as required by the Act, the City has prepared a Preliminary Project and Financing Plan for Reinvestment Zone Number Ten, City of Mesquite, Texas (Polo Ridge) dated December 4, 2017 (hereinafter referred to as the "Preliminary Project and Finance Plan") for a proposed tax increment reinvestment zone containing the real property within the Zone; and

WHEREAS, notice of the public hearing on the creation of the proposed zone was published in a newspaper of general circulation in the City and in a newspaper of general circulation in the ETJ on or before November 27, 2017, which date is the seventh (7th) day before the public hearing held on December 4, 2017; and

WHEREAS, on December 4, 2017, the City Council opened a public hearing in accordance with Section 311.003(c) of the Act and interested persons were allowed to speak for or against the creation of the Zone, the boundaries of the Zone, and the concept of tax increment financing, and owners of property in the proposed Zone were given a reasonable opportunity to protest the inclusion of their property in the Zone; and

WHEREAS, after all comments and evidence, both written and oral, were received by the City Council, the public hearing was closed on December 4, 2017; and

WHEREAS, the public hearing was held in full accordance with Section 311.003(c) of the Act; and

WHEREAS, the City has taken all actions required to create the Zone including, but not limited to, all actions required by the home-rule Charter of the City, the Act, Chapter 551 of the Texas Government Code, commonly referred to as the Texas Open Meetings Act, and all other laws applicable to the creation of the Zone; and

WHEREAS, the percentage of the property in the proposed zone, excluding property that is publicly owned, that is currently used for residential purposes is less than thirty percent (30%); and

WHEREAS, a Preliminary Project and Finance plan has been prepared for the proposed reinvestment zone.

NOW THEREFORE, BE IT ORDAINED BY THE CITY COUNCIL OF THE CITY OF MESOUITE, TEXAS:

SECTION 1. RECITALS INCORPORATED.

That the facts and recitations contained in the preamble of this Ordinance are hereby found and declared to be true and correct and are incorporated and adopted as part of this Ordinance for all purposes.

SECTION 2. FINDINGS.

That the City Council, after conducting the above described hearing and having heard the evidence and testimony presented at the hearing, has made the following findings and determined based on the evidence and testimony presented to it:

(a) That the public hearing on the creation of the proposed reinvestment zone has been properly called, held and conducted and that notice of such hearing has been published as required by applicable law, including the Act, and that owners of property within the proposed reinvestment zone were given a reasonable opportunity to protest the inclusion of their

Polo Ridge TIRZ #10 Creation Page 2

Polo Ridge TIRZ #10 Creation Page 1

Polo Ridge TIRZ No. 10 Designation Ordinance No. 4525

property in the proposed reinvestment zone; and

- (b) That creation of the proposed reinvestment zone with boundaries as described and depicted in Exhibits A and B will result in benefits to the City, its residents and property owners, in general, and to the property, residents and property owners in the reinvestment zone; and
- (c) That the proposed reinvestment zone, as described and depicted in Exhibits A and B, meets the criteria for the creation of a reinvestment zone set forth in the Act in that:
 - 1. It is a geographic area located wholly within the ETJ of the City; and
 - The area is predominately open, unproductive and undeveloped or underdeveloped, and the lack of necessary public improvements and other facilities substantially impairs the sound growth of the City; and
- (d) That thirty percent (30%) or less of the property in the proposed reinvestment zone, excluding property that is publicly owned, is currently used for residential purposes; and
- (e) That the total appraised value of taxable real property in the proposed reinvestment zone, together with the total appraised value of taxable real property in all other existing reinvestment zones within the City, according to the most recent appraisal rolls of the City, does not exceed twenty-five percent (25%) of the current total appraised value of taxable real property in the City and in the industrial districts created by the City, if any; and
- (f) That the improvements in the proposed reinvestment zone will significantly enhance the value of all taxable real property in the proposed reinvestment zone and will be of general benefit to the City; and
- (g) That the development or redevelopment of the property in the proposed reinvestment zone will not occur solely through private investment in the reasonably foreseeable future; and
- (h) That the proposed reinvestment zone will promote development or redevelopment of the property within the proposed reinvestment zone; and
- The City Council has prepared the Preliminary Project and Finance Plan prior to the execution of this Ordinance; and
- (j) The City Council finds that the Preliminary Project and Finance Plan is feasible.

SECTION 3. DESIGNATION AND NAME OF THE ZONE.

Pursuant to the authority of, and in accordance with the requirements of the Act, the City Council hereby designates the area described and depicted in *Exhibits A* and *B* hereto as a tax increment reinvestment zone. The name assigned to the zone for identification is **Reinvestment Zone**Number Ten, City of Mesquite, Texas (Polo Ridge) (hereinafter referred to as the "Zone").

Polo Ridge TIRZ #10 Creation Page 3

SECTION 4. BOARD OF DIRECTORS.

- (a) The City Council hereby creates a board of directors for the Zone (bereinafter referred to as the "Board") consisting of seven (7) members all appointed by the City Council. Council Members may serve as Board members.
- (b) The Board members appointed to the Board shall be eligible to serve on the Board if that person is at least 18 years of age, and is a resident of the county in which the Zone is located or a county adjacent to that county.
- (c) The Board shall make recommendations to the City Council concerning the administration, management, and operation of the Zone. The Board shall prepare or cause to be prepared and adopt a project plan and a reinvestment zone financing plan for the Zone (hereinafter referred to as the "Project and Finance Plan") as required by the Act, and shall submit the Project and Finance Plan to the City Council for approval. The Board shall consider amendments to the Project and Finance Plan on its own initiative or upon submission by the City Council, but amendments considered by the Board shall not take effect unless and until adopted by City Council.
- (d) Directors shall not receive any salary or other compensation for their services as directors.
- (e) Members of the Board shall be appointed for terms of two years. The terms of the Board members may be staggered. The City Council may remove and replace Board members at any time during a term.
- (f) The initial Board shall be seven members and the following shall be members:
 - 1. Stan Pickett
 - 2, Jeff Casper
 - 3. Bruce Archer
 - 4. Dan Aleman
 - Greg Noschese
 - 6. Tandy Boroughs
 - To be appointed

The City Council hereby appoints Mayor Stan Pickett to serve as chairman of the Board for the remainder of calendar year 2017 and during calendar year 2018. Before the end of calendar year 2018 and each calendar year thereafter, the City Council shall appoint one member of the Board to serve as chairman for a term of one year that begins on January 1 of the following year. If the City Council does not appoint a chairman during that period, the Mayor of the City automatically appointed to serve as chairperson for the term that begins on January 1 of the following year. The Board may elect a vice-chairman to preside in the absence of the chairman or when there is a vacancy in the office of chairman. The Board may elect other officers as it considers appropriate.

Polo Ridge TIRZ #10 Creation Page 4

Polo Ridge TIRZ No. 10 Designation Ordinance No. 4525

SECTION 5. DURATION OF THE ZONE.

That the Zone shall take effect immediately upon the passage of this Ordinance, consistent with Section 311.004(a)(3) of the Act, and termination of the Zone shall occur upon the earlier of any of the following: (i) on December 31, 2048; or (ii) an earlier or later termination date designated by an ordinance adopted under Section 311.007(c) of the Act; or (iii) the date on which all project costs, tax increment bonds and interest on those bonds, and other obligations of the Zone have been paid in full, in accordance with Section 311.017 of the Act.

SECTION 6. TAX INCREMENT BASE AND TAX INCREMENT.

Pursuant to Section 311.012(c) of the Act, the tax increment base of the City, or any other taxing unit participating in the Zone, is the total taxable value, as of January 1, 2017, of all real property taxable by the City or other taxing unit participating in the Zone, and located in the Zone for the year in which the Zone was designated as a reinvestment zone (the "Tax Increment Base") or if the City does not levy an ad valorem tax in the year in which the Zone is designated, the Tax Increment Base is determined by the appraisal district in which the Zone is located in accordance with Section 311.012(c) of the Act. Pursuant to Section 311.013(I) of the Act, the amount of the tax increment for a year is not to exceed fifty-one percent (51%) of real property taxes levied and collected by the City and all or a portion of property taxes of other taxing units participating in the Zone and located in the Zone (as set forth in an agreement to participate in the Zone) for that year on the Captured Appraised Value (defined below) of real property taxable by the City or other taxing unit participating in the Zone and located in the Zone (the "Tax Increment"). Consistent with Section 311.012(b) of the Texas Tax Code, as amended, the Captured Appraised Value of real property taxable by the City or other taxing unit participating in the Zone for a year is the total taxable value of all real property taxable by the City or other taxing unit participating in the Zone and located in the Zone for that year less the Tax Increment Base of the City or other taxing unit participating in the Zone (the "Captured Appraised Value").

SECTION 7. TAX INCREMENT FUND.

That there is hereby created and established a "Tax Increment Fund" for the Zone, that may be divided into subaccounts as set forth in the Project and Finance Plan, into which the Tax Increment of the City and participating taxing units, if any, as such increments are described in the Project and Finance Plan and includes administration costs, less any of the amounts not required to be paid into the Tax Increment Fund pursuant to the Act, are to be deposited. The Tax Increment Fund and any subaccounts shall be maintained at the affiliated depository bank of the City and shall be secured in the manner prescribed by law for funds of Texas cities. In addition, all revenues to be dedicated to and used in the Zone shall be deposited into the Tax Increment Fund from which money will be disbursed to pay project costs, plus interest, for the Zone. Surplus funds in the Tax Increment Fund shall be disbursed as authorized and provided in the Act.

SECTION 8. SEVERABILITY CLAUSE.

That should any provision, section, subsection, sentence, clause or phrase of this Ordinance be declared unconstitutional or invalid by a court of competent jurisdiction, it is expressly provided that any and all remaining portions of this Ordinance shall remain in full force and effect. The City of Mesquite hereby declares that it would have passed this Ordinance, and each provision, section, subsection, sentence, clause or phrase thereof irrespective of the fact that any one or more provisions, sections, subsections, sentences, clauses and phrases be declared unconstitutional or invalid.

SECTION 9. OPEN MEETINGS.

That it is hereby found, determined, and declared that sufficient written notice of the date, hour, place and subject of the meeting of the City Council at which this Ordinance was adopted was posted at a place convenient and readily accessible at all times to the general public at the Municipal Center and at the City Hall of the City for the time required by law preceding its meeting, as required by the Texas Open Meetings Act, Chapter 551 of the Texas Government Code, and that this meeting has been open to the public as required by law at all times during which this Ordinance and the subject matter hereof has been discussed, considered, and formally acted upon. The City Council further ratifies, approves and confirms such written notice and the contents and posting thereof.

SECTION 10. EFFECTIVE DATE.

That this Ordinance shall be in full force and effect from and after its passage as required by law.

DULY PASSED AND APPROVED by the City Council of the City of Mesquite, Texas, on the 4th day of December, 2017.

Stan Pickett Mayor

ATTEST: APPROVED:

ja Land B. J. Smith

Polo Ridge TIRZ #10 Creation Page 6