

Amended Project and Financing Plan Town East & Skyline Tax Increment Reinvestment Zone No. 9

(with Big Town Expansion)

December 2017





Table of Contents

City of Mesquite

Department of Economic Development

David Witcher Director of Economic Development

Phone: (972) 216-6340 Mobile: (682) 540-4480

E-mail: dwitcher@cityofmesquite.com

Kim Buttram

Assistant Director of Economic Development

Phone: (972) 216.6446 Mobile: (214) 212.4997

E-mail: kbuttram@cityofmesquite.com

1515 N. Galloway Ave. Mesquite, TX 75149

Description of the Zone	
Introduction	3
Actions Taken to Date	4
TIRZ Boundary Descriptions	5-10
Land Use	11-12
Zoning	13-15
Economic Impact	
Market Characteristics	16
Preliminary Assumptions	17-18
Acreage Development Timeline	19
Regional Impact	20
Employment	21-22
Annual Revenue by Jurisdiction	23
Cumulative Impact	24
Tax Increment Projections	
Expanded Revenue Projections	25-27
Expanded Expenditure Projections	28-30
Expanded Project Plan and Costs	31
Ordinances	
TIRZ Designation Ordinance No. 4466	32-36

Description of the Zone



Introduction

Tax Increment Financing Program

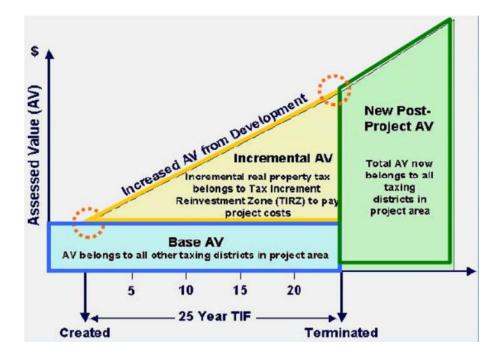
Chapter 311 of the Texas Tax Code (the TIF Act) authorizes the governing body of a municipality to promote redevelopment of a contiguous or noncontiguous geographic area by designating it a Tax Increment Reinvestment Zone (TIRZ). The future value of private investment within a TIRZ is leveraged to finance public improvements, to enhance existing public infrastructure, and to maximize the benefits of other incentive tools. Public investment in TIRZ, using tax increment as a financing mechanism, stimulates private sector investment in areas of the City that would not otherwise attract market interest. Taxing entities, including MISD, can opt in at a participation rate of their choosing, electing to contribute 0% to 100% of their tax increment into the zone.

Key Points:

- Chapter 311 of the Texas Code controls all procedures for the creation of a TIRZ
- Base value set at current assessed value (as of January 1)
- Development over time increases assessed value
- Higher assessed value results in additional real property tax revenues

Once a TIRZ has been established, incremental real property taxes resulting from new construction, public improvements and redevelopment efforts accrue to the various taxing entities. Local taxing entities retain the right to determine the amount of the tax increment. The City enters into written Interlocal Agreements with all participating taxing entities to specify: (1) the conditions for payment of tax increment into a tax increment fund, (2) the portion of tax increment to be paid by each entity into the tax increment fund, and (3) the term of the Interlocal Agreement.

The amount of a taxing unit's tax increment for a year is the amount of property taxes levied and collected by the unit for that year on the "captured" appraised value of real property taxable by the unit and located in the TIRZ. Captured appraised value is the total appraised value of all real property taxable by the unit and located in a TIRZ for that year less the total appraised value of taxable real property in the base year (the year in which zone was designated by ordinance).



Board of Director Responsibilities

The TIRZ Board prepares and adopts a project plan and a reinvestment zone financing plan and submits the plans to the City Council that designated the zone. Once a TIRZ project and financing plan has been approved by the City Council, the Board monitors the ongoing performance of the TIRZ by reviewing the construction status of proposed public improvements and amenities, reviewing the status of the tax increment fund, approving amendments to the project and financing plan, and recommending certain actions by City Council related to the TIRZ. The TIRZ Board must comply with the Texas Open Meetings Act as well as with all subsequent City Code provisions for City Boards and Commissions, to the extent that there is no conflict with the TIF Act.

Town East & Skyline TIRZ No. 9 Actions Taken to Date

The City of Mesquite formally created the Town East & Skyline Tax Increment Reinvestment Zone through the passage of City Ordinance No. 4466 on December 19, 2016, and the duration of the Zone will be for 30 years, expiring on December 31, 2046, if not sooner terminated.

The overall TIRZ contains multiple contiguous properties and will include 75 percent of the tax increments of the City—no other taxing jurisdictions are expected to participate. Required public notices were delivered and a public hearing was held in compliance with Section 311.003(c)(d) of the Tax Increment Financing Act.

A market analysis of the Big Town area suggests expansion of the TIRZ will help build on the successful base of Skyline Industrial Park and allow for infrastructure financing to further develop this vital portion of the City's industrial base. The highway and thoroughfare access in this area and increasing demand for industrial facilities close to the Dallas metropolitan area offer opportunities for increased visibility and economic development success in attracting other like employers. Mesquite's marketing strengths and continued economic development policies will support full development of an expanded Zone. Key Goals for Development:

- Industrial
- Restaurant
- Retail
- Entertainment

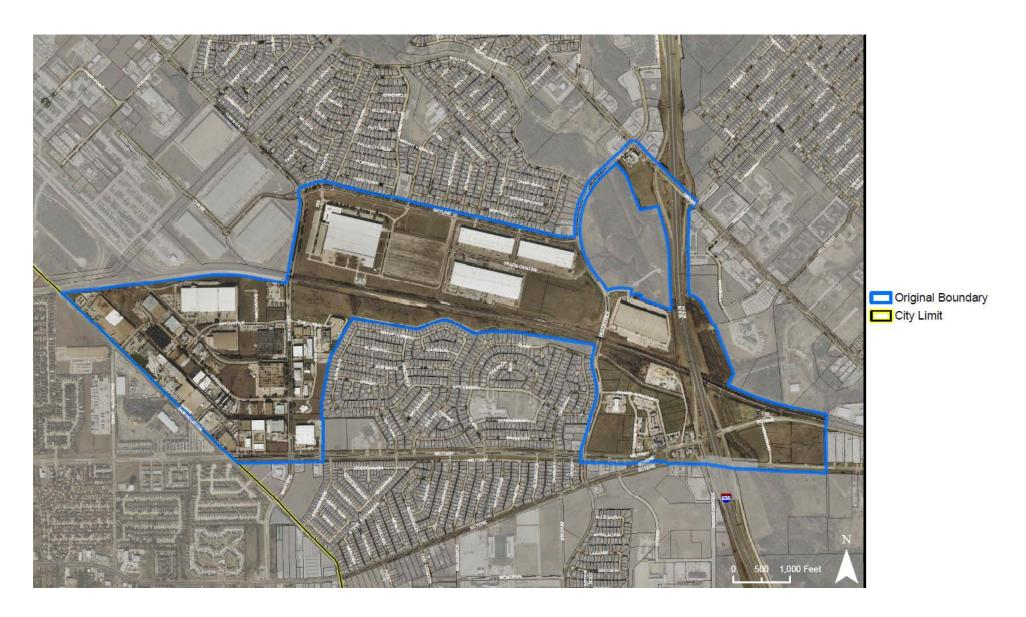


A notable example is the recent construction of a new 355,000 square foot FedEx distribution facility, adding more than 260 new jobs and transforming one of the City's major gateways.

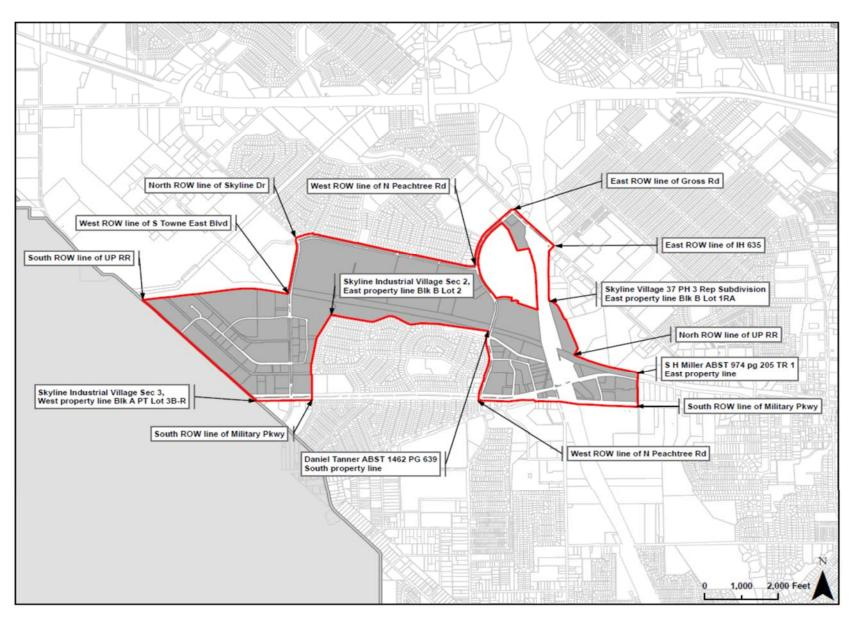
The original TIRZ base year tax was amended in 2016, with a value of \$165,554,006, and combined with a proposed 2017 expanded noncontiguous area base value of \$101,181,020, yields a combined base value of \$266,735,026. The projected growth in taxable value per year is shown on Pages 25 through 27. The estimated taxable value at the end of the 30-year term then becomes \$410,592,820.

A Final Project and Financing Plan for the original TIRZ was adopted by the Board and approved by the City Council on December 4, 2017. The Board subsequently adopted an Amended TIRZ Project and Financing Plan and the City Council is scheduled to approve the Amended Project and Financing Plan at the December 18, 2017, City Council meeting following a public hearing to obtain input from interested parties for or against the expansion of the TIRZ boundaries.

Town East & Skyline TIRZ No. 9 Boundary



Town East & Skyline TIRZ No. 9 Boundary Description



Town East & Skyline TIRZ No. 9 Boundary Description

Beginning at a point of intersection of the south ROW line of Union Pacific Railroad and the west property line of Skyline Industrial Village Sec. 3 Blk A, PT Lot 3b-R, thence

Easterly along the south ROW line of Union Pacific Railroad to a point where said line intersects with the west ROW line of S Town East Blvd, thence

Northerly along the west ROW line of S Town East Blvd to a point where said line intersects with the north ROW line of Skyline Drive, thence

Easterly along the north ROW line of Skyline Drive to a point where said line intersects with the west ROW line of N Peachtree Road, thence

Northerly along the west ROW line of N Peachtree Road to a point where said line intersects with the east ROW line of Gross Road, thence

Southerly along the east ROW line of Gross Road to a point where said line intersects with the east ROW line of IH 635, thence

Southerly along the east ROW line of IH 635 to a point where said line intersects with the east property line of Skyline Village 37 PH 3 Rep Subdivision Blk B Lot 1RA, thence

Southerly along the east property line of Skyline Village 37 PH 3 Rep Subdivision Blk B Lot 1RA to a point where said line intersects with the north ROW line of Union Pacific Railroad, thence

Easterly along the north ROW line of Union Pacific Railroad to a point where said line intersects with the east property line of S H Miller ABST 974, Page 205 Tract 1, thence

Southerly along east property line of S H Miller ABST 974, Page 205 Tract 1 to a point where said line intersects with the south ROW line of Military Parkway, thence

Westerly along the south ROW line of Military Parkway to the common boundary of Rodeo City TIRZ No. One and continuing west adjacent to said common boundary where said common boundary intersects Scyene Road, thence

Westerly along the south ROW line of Military Parkway to a point where said line intersects with the west ROW line of N Peachtree Road, thence

Northerly along the west ROW line of N Peachtree Road to a point where said line intersects with the south property line of Daniel Tanner ABST 1462, Page 639, thence

Westerly along the south property line of Daniel Tanner ABST 1462, Page 639 to a point where said line intersects with the east property line of Skyline Industrial Village Sec. 2 Blk B Lot 2, thence

Southerly along the east property line of Skyline Industrial Village Sec. 2 Blk B Lot 2 to a point where said line intersects with the south ROW line of Military Parkway, thence

Westerly along the south ROW line of Military Parkway to a point where said line intersects with the west property line of Skyline Industrial Village Sec. 3 Blk A, PT Lot 3B-R, thence

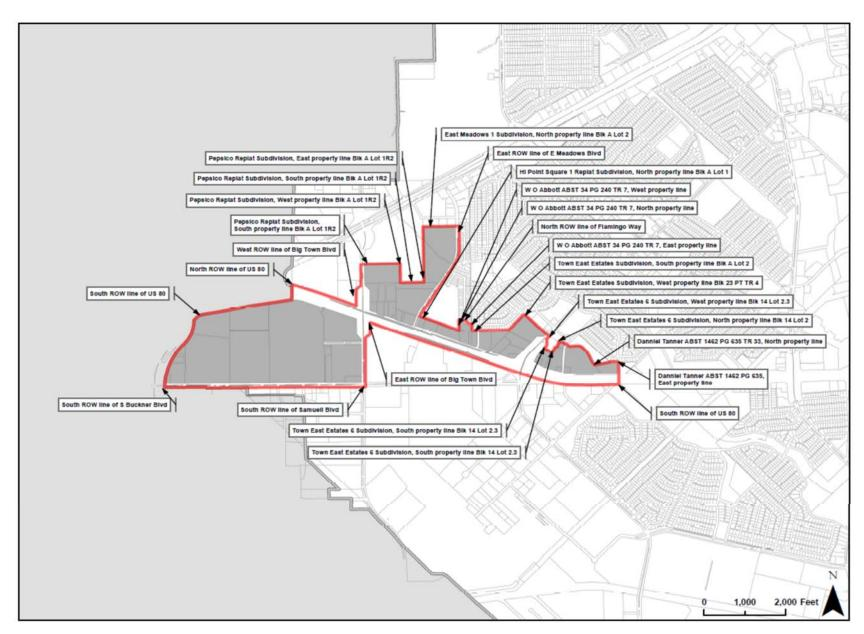
Northerly along the west property line of Skyline Industrial Village Sec. 3 Blk A, PT Lot 3B-3 to a point where said line intersects with the south ROW line of Union Pacific Railroad, which is the point of beginning.

The geographic area of the TIRZ boundary is exclusive of the boundaries of TIRZ No. Seven, commonly known as Verde Center, and located in the northwest area of the Zone (no tract of land can be located in more that one TIRZ).

Town East & Skyline TIRZ No. 9 Big Town Area Expansion Boundary



Town East & Skyline TIRZ No. 9 Big Town Area Boundary Description



Town East & Skyline TIRZ No. 9 Big Town Area Boundary Description

Beginning at a point of intersection of the south ROW line of Samuell Blvd and west boundary of Buckner Crossing Subdivision Blk A/8476 PT Lot 2, thence

Northerly along the west ROW line of Buckner Crossing Subdivision Blk A/8476 to a point where said line intersects with the north ROW line of US Highway 80, thence

Easterly along the north ROW line of US Highway 80 to a point where said line intersects with the west ROW line of US Highway 80, thence

Northerly along the west ROW line of Big Town Blvd to a point where said line intersects with the south property line of Pepsico Replat Subdivision Blk A Lot 1R2, thence

Easterly along the south property line of Pesico Replat Subdivision Blk A Lot 1R2 to a point where said line intersects with the west property line of Pepsico Replat Subdivision Blk A Lot 1R2, thence

Southerly along the west property line of Pepsico Replat Subdivision Blk A Lot 1R2 to a point where said line intersects with the south property line of Pesicio Replat Blk A Lot 1R2, thence

Easterly along the south property line of Pepsico Replat Subdivision Blk A Lot 1R2 to a point where said line intersects with the east property line of Pepsico Replat Subdivision Blk A Lot 1R2, thence

Northerly along the east property line of Pepsico Replat Subdivision Blk A Lot 1R2 to a point where said line intersects with the north property line of East Meadows Subdivision Blk A Lot 2, thence

Easterly along the north property line of East Meadows 1 Subdivision Blk A Lot 2 to a point where said line intersects with the east ROW line of E Meadows Blvd, thence

Southerly along the east ROW line of E Meadows Blvd to a point where said line intersects with the north property line of Hi Point Square 1 Replat Subdivision Blk A Lot 1, thence

Easterly along the north property line of Hi Point Square 1 Replat Subdivision Blk A Lot 1 to a point where said line intersects with the west property line of W O Abbott ABST 34, Page 240 Tract 7, thence

Northerly along the west property line of W O Abbott ABST 34, Page 240 Tract 7 to a point where said line intersects with the north property line of W O Abbott ABST 34, Page 240 Tract 7, thence

Easterly along the north property line of W O Abbott ABST 34, Page 240 Tract 7 to a point where said line intersects with the north ROW line of Flamingo Way, thence

Southerly along the north ROW line of Flamingo Way to a point where said line intersects with the east property line of W O Abbott ABST 34, Page 240 Tract 7, thence

Southerly along the east property line of W O Abbott ABST 34, Page 240 Tract 7 to a point where said line intersects with the south property line of Town East Estates Subdivision Blk A Lot 2, thence

Easterly along the south property line of Town East Estates Subdivision Blk A Lot 2 to a point where said line intersects with the west property line of Town East Estates Subdivision Blk 23 PT Tract 4, thence

Easterly along the west property line of Town East Estates Subdivision Blk 23 PT Tract 4 to a point where said line intersects with the west property line of Town East Estates 6 Subdivision Blk 14 Lot 2.3, thence

Southerly along the west property line of Town East Estates 6 Subdivision Blk 14 Lot 2.3 to a point where said line intersects with the south property line of Town East Estates 6 Subdivision Blk 14 Lot 2.3, thence

Easterly along the south property line of Town East Estates 6 Subdivision Blk 14 Lot 2.3 to a point where said line intersects with the south property line of Town East Estates 6 Subdivision Blk 14 Lot 2.3, thence

Northerly along the south property line of Town East Estates 6 Subdivision Blk 14 Lot 2.3 to a point where said line intersects with the north property line of Town East Estates 6 Subdivision Blk 14 Lot 2, thence

Easterly along the north property line of Town East Estates 6 Subdivision Blk 14 Lot 2 to a point where said line intersects with the north property line of Daniel Tanner ABST 1462, Page 635 Tract 33, thence

Easterly along the north property line of the Daniel Tanner ABST 1462, Page 635 Tract 33 to a point where said line intersects with the east property line of the Daniel Tanner ABST 1462, Page 635 Tract 33, thence

Southerly along the east property line of the Daniel Tanner ABST 1462, Page 635 Tract 33 to a point where said line intersects with the south ROW line of US Highway 80, thence

Westerly along the south ROW line of US Highway 80 to a point where said line intersects with the east ROW line of Big Town Blvd, thence

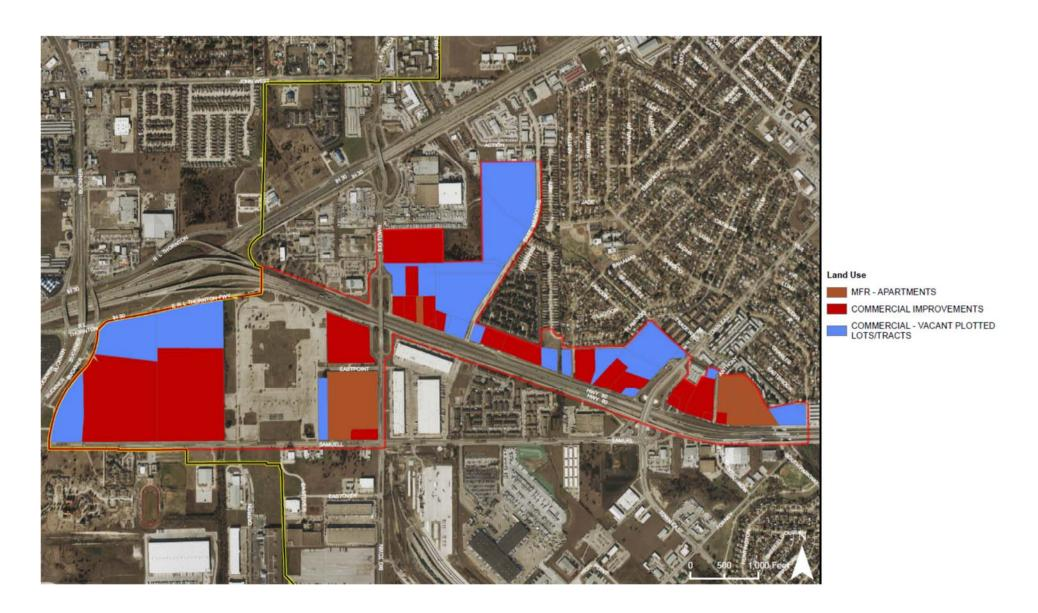
Southerly along the east ROW line of Big Town Blvd to a point where said line intersects with the south ROW line of Samuell Blvd, thence

Westerly along the south ROW line of Samuell Blvd to a point where said line intersects with the west boundary line of Buckner Crossing Subdivision Blk A/8476 PT Lot 2, which is the point of beginning.

Town East & Skyline TIRZ No. 9 Land Use



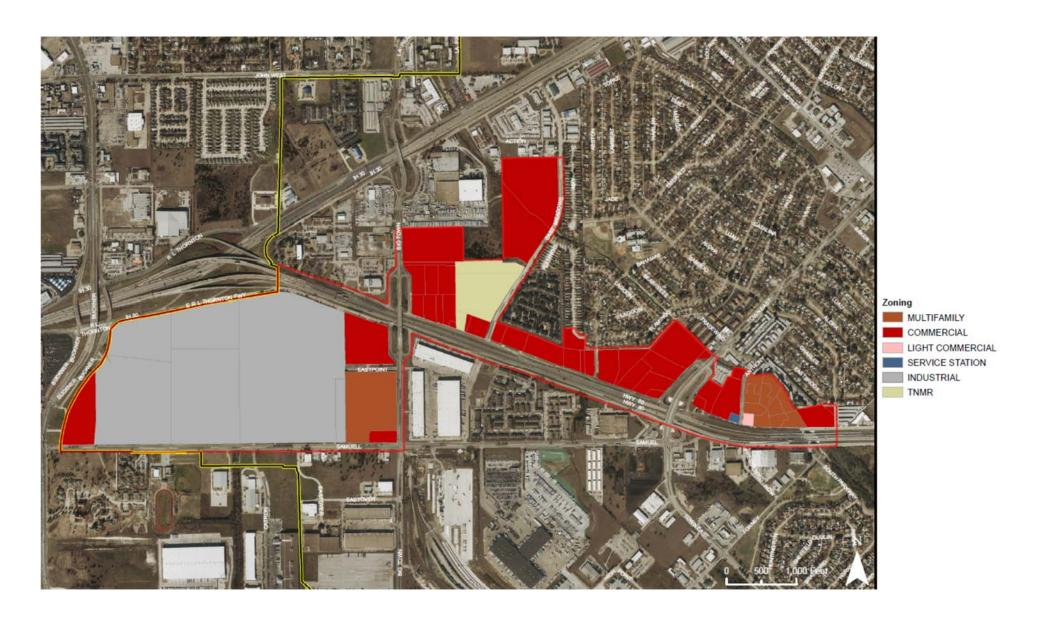
Town East & Skyline TIRZ No. 9 Big Town Area Land Use



Town East & Skyline TIRZ No. 9 Zoning



Town East & Skyline TIRZ No. 9 Big Town Area Zoning



Town East & Skyline TIRZ No. 9 Zoning Characteristics

Skyline Logistics HUB Overlay District

The diverse manufacturing and distribution uses that congregate around the Big Town and Town East Boulevards, and that stretch from Interstate Highway 30 to Skyline Boulevard, form the heart of Mesquite's industrial sector. Businesses within the area depend primarily upon long-haul carriers for shipping and delivery to a degree not—found anywhere else in the City. The purpose of the Skyline Logistics Hub Overlay District is to enhance the economic—stature of the sector and deal with some of the externalities of such intense activity. To this end, the District is intended—to:

- Create identity for the concentration of industrial land uses within the area, and provide opportunities for transportation funding through programs that support industrial and economic development.
- Recognize the importance of the area to the City's economic well-being, and preserve and encourage the further development of available land within the area for industry, which creates jobs and improves the tax base.
- Protect through reasonable regulation the residential enclaves within and on the boundary of the area from the external impacts of heavy industry, trucking and land uses that support trucking activity.
- Adopt responsible environmental and aesthetic measures to bring visual order, cleanliness and appeal to the Big Town Gateway in keeping with the industrial character of the area.

District Gateways

Key entrances into the SLH Overlay District as shown in the illustration below are designated as "District Gateways." Parcels within a District Gateway that may be rezoned in the future (including a conditional use permit), platted or replatted, developed or redeveloped, or that receives a variance or special exception, which allows the property to be occupied by a use or developed in a manner not previously allowed, will be designed and modified to comply with applicable gateway provisions of the City's Community Appearance Manual and the SLH Ordinance No. 4371.

The SLH Overlay District does not expand industrial uses into existing residential areas, and regulations to protect homes from the negative side effects of industry and heavy truck traffic will remain in place.



Expanded Town East & Skyline TIRZ No. 9 Economic Feasibility

Market Analysis

In November 2017, a market analysis was prepared by Insight Research Corporation for the Skyline Industrial and Big Town areas to analyze market demand and market capacity for redevelopment along the US Highway 80 Corridor. The economic and development opportunities within the study area focused on Industrial, Restaurant, Retail and Entertainment.

The following is a summary of that study, which is on file in the Mesquite Office of Economic Development.

Development Activity & Market Characteristics

	MESQUITE AREA TOTALS INDUSTRIAL PROPERTY											
		City of Mesquite's Industrial Inventory	Industrial Property Occupancy Percent	Dallas Metro Division	Percentage of Dallas Metro							
2013	Q4	180,145,000	96.7%	450,204,746	40.01%							
2014	Q4	184,135,900	91.4%	460,385,951	40.00%							
2015	Q4	187,726,403	92.1%	473,412,291	39.65%							
2016	Q4	189,994,266	92.6%	488,394,291	38.90%							
2017	Q4	199,241,994	91.9%	498,844,291	39.94%							

Competing CBRichard Ellis Industrial Submarkets: East Dallas, Northeast Dallas, South Dallas



Town East / Skyline Industrial District TIF #9
Acreage of Development Potential

	Total Acres	Built in Square Feet	Vacant Square Feet	Acres Buildable	Acres with Redevelopment Potential
Original TIF	637	5,249,732	1,031,159	139	To Be Determined
Expanded TIF	358	2,271,066	122,301	78	To Be Determined
Total	995	7,520,798	1,153,460	217	Estimated 40+

Town East & Skyline TIRZ No. 9 Preliminary Assumptions

Impact Analysis Preliminary Assumptions

			musuai		
Infrastructure			Added Capital Investments		
Land Added Capital Investments	8 Acres		Added Land (\$2.00 psf) Building Construction (\$44 psf) Furniture, Fixtures & Equipment (\$44 psf) Total	200 Acres 4,479,200 Square Feet	\$17,423,280 \$230,948,800 \$197,084,800 \$445,456,880
Construction (2018 through 2046) Project Entertainment Skyline Drive Executive Circle Executive Blvd Screening Walls	\$2,000,000 \$4,850,000 \$4,850,000 \$6,500,000 \$2,000,000	\$21,700,000	Construction Workers Annual Operating Costs Annual Employment		2,309
Heritage Trail Extension (Peachtree) ROWS Lights/Signals	\$1,000,000 \$500,000		Number of Employees as FTEs Average Wages Excluding Benefits Annual Payroll		2,222 \$35,000 \$77,755,376
Construction Workers		217	Annual Purchases		
Annual Operating Costs		61 450 000	Taxable Purchases Non Taxable Purchases Total Purchases		\$1,332,949 <u>\$1,777,266</u> \$3,110,215
Administrative Costs		\$1,450,000			
Entertainment			Restaurant		
Added Capital Investments			Existing Base in Known Projects Added Capital Investments		
Land (\$6 psf) Building Construction 2019 (\$250 psf) Furniture, Fixtures & Equipment (\$35 psf) Total	5 Acres 50,000 Sq Ft	\$12,500,000 <u>\$1,750,000</u> \$14,250,000	Added Land (\$6.00 psf) Building Construction (\$210 psf) Furniture, Fixtures & Equipment (\$67 psf) Total	11 Acres 101,200 Sq Ft \$6,780,400	\$2,951,520 \$21,252,000 \$6,780,400 \$30,983,920
Construction Workers		125			
Annual Operating Costs at Full Development			Construction Workers Annual Operating Costs		213
Gross Retail Sales (\$100 psf) Wholesale Purchases		\$5,000,000 \$2,000,000	Gross Retail Sales (\$230 psf) Wholesale Purchases		\$23,276,000 \$9,310,400
Annual Employment			Annual Employment		
Number of Employees as FTEs Average Wages Excluding Benefits Annual Payroll		50 \$24,000 \$1,200,000	Number of Domestic Employees Average Wages Excluding Benefits Annual Payroll		202 <u>\$24,000</u> \$4,857,600
Annual Purchases			Annual Purchases		
Taxable Purchases & Services Non Taxable Purchases Total Purchases		\$200,000 <u>\$250,000</u> \$450,000	Taxable Purchases Non Taxable Purchases Total Purchases		\$931,040 \$1,163,800 \$2,094,840

Industrial

Town East & Skyline TIRZ No. 9 Preliminary Assumptions

Impact Analysis Preliminary Assumptions

Retail			Employee Residence Assumptions			
Added Capital Investments Added Land (\$6.00 psf) Building Construction (\$200 psf) Furniture, Fixtures & Equipment (\$27 psf) Total	20 Acres 161,000 Square Feet 4,347,000	\$4,560,240 \$29,184,938 \$4,347,000 \$38,092,178	State of Texas Dallas County City of Mesquite Mesquite I S D Dallas Co Comm. College			92% 60% 40% 45% 40%
Construction Workers		292	Tax Assumptions			
Annual Operating Costs			Property Taxes (per \$100 of Value)	Residential	Business Real Estate	Business Personal Property
Gross Retail Sales (\$210 psf) Inventory Wholesale Purchases		\$17,115,000 \$748,781 \$6,846,000	Dallas County City of Mesquite Mesquite I S D	\$0.53250 \$0.73400 \$1.46000	\$0.53250 \$0.73400 \$1.46000	\$0.53250 \$0.73400 \$1.46000
Annual Employment			Dallas Co Comm. College Total	\$0.12424 \$2.85074	\$0.12424 \$2.85074	\$0.12424 \$2.85074
Number of Employees as FTEs Average Wages Excluding Benefits Annual Payroll		322 <u>\$24,000</u> \$7,728,000	Sales Taxes State of Texas			6.25%
Annual Purchases			City of Mesquite Total			2.00% 8.25%
Taxable Purchases Non Taxable Purchases Total Purchases		\$1,352,400 \$1,690,500 \$3,042,900	Assessed valuation is based on 100% of market v. Source: Dallas County Appraisal District webs Source: Texas Comptroller's Office, Sales Tax	site dallascad.org	55	

Town East & Skyline TIRZ No. 9 Development Potential by Acreage (square feet)

2025

12,250

2026

0 1,353,400

36,750 1,353,400

2027

337,500

337,500

Town East / Skyline Industrial District TIF #9 Summary of Investment

	Square	Capital
Development	Feet	Investment
Infrastructure		\$21,700,000
Entertainment	50,000	\$14,250,000
Industrial	4,479,200	\$445,457,000
Restaurant	101,200	\$30,984,000
Retail	161,000	\$38,092,000
Total	4,791,400	\$550,483,000

MESQUITE TOWN EAST / SKYLINE DISTRICT TIF #9 DEVELOPMENT TIMING

TIF #9, DEVELOPMENT TOTALS Underway, Announced and/or Market Driven Forecast	Acres	2017	2018	2019	2020	2021	2022	2023	2024	
Entertainment	5.0	0	0	50,000	0	0	0	0	0	
Industrial	200	0	344,000	500,000	300,000	0	0	990,900	0	
Restaurants	10	0	0	15,700	0	0	0	6,250	18,250	
Retail/Service	20	0	64,500	4,500	12,500	0	0	12,500	0	
Total Annual SF All Uses, Excludes Infrastructure	236	0	408,500	570,200	312,500	0	0	1,009,650	18,250	
TIF #9, DEVELOPMENT TOTALS Underway, Announced and/or Market Driven Forecast	Acres	2029	2030	2031	2032	2033	2034	Totals		
Entertainment	5.0	0	0	0	0	0	0	50	000	
Industrial	200	653,400	0	0	0	0	0	4,479	200	
Restaurants	10	12,250	6,000	18,250	6,000	0	6,250	101,	200	
Retail/Service	20	32,500	10,000	0	0	0	0	161	000	
Total Annual SF All Uses, Excludes Infrastructure	236	698,150	16,000	18,250	6,000	0	6,250	4,791	400	

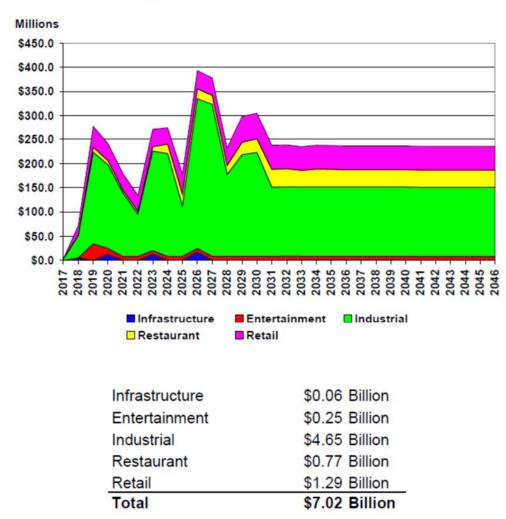
2028

Town East & Skyline TIRZ No. 9

Regional Economic Impact (7 Counties in Dallas MA)

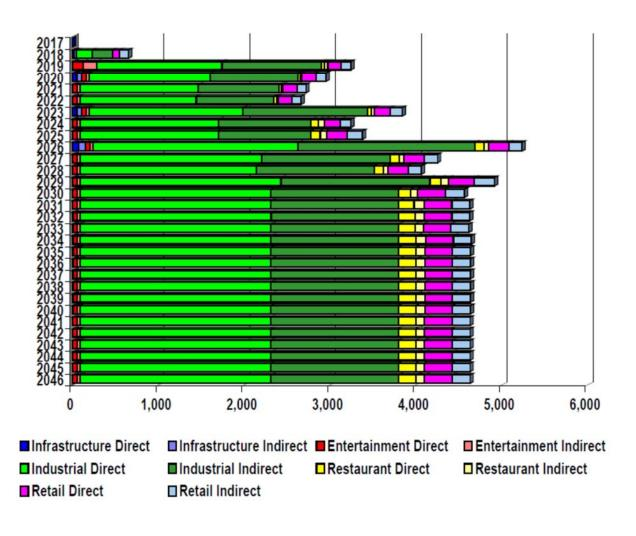
Town East / Skyline Industrial District TIF #9 Economic Impact, Annual, 2017 through 2046

New Economic Impact to the Region: \$7.02 Billion



Town East & Skyline TIRZ No. 9 Employment Potential Impact

Town East / Skyline Industrial District TIF #9 Employment Impact, 2017 through 2046



Town East & Skyline TIRZ No. 9 Employment Potential Impact

Town East / Skyline Industrial District TIF #9
Annual Employment Impact, 2017 through 2046
2,796 New On-Site Jobs in the District
At full development by 2035

	To	otal All Us	es		
Year	Direct	Const.	Indirect	Direct & Indirect	
2017	0	0	0	0	
2018	0	290	364	655	
2019	1,276	495	1,475	3,246	
2020	1,496	206	1,256	2,958	
2021	1,599	25	1,098	2,722	
2022	1,599	0	1,067	2,666	
2023	1,599	523	1,723	3,844	
2024	1,894	39	1,312	3,245	
2025	1,931	76	1,375	3,382	
2026	2,004	847	2,388	5,239	
2027	2,356	150	1,749	4,255	
2028	2,444	2	1,622	4,067	
2029	2,444	380	2,096	4,920	
2030	2,703	34	1,831	4,569	
2031	2,735	40	1,858	4,633	
2032	2,771	15	1,845	4,632	
2033	2,783	2	1,835	4,621	
2034	2,783	16	1,851	4,650	
2035	2,796	3	1,841	4,640	← Assumes full development in Year 20
2036	2,796	2	1,841	4,639	
2037	2,796	3	1,841	4,640	
2038	2,796	3	1,841	4,640	
2039	2,796	3	1,841	4,640	
2040	2,796	3	1,841	4,640	
2041	2,796	0	1,838	4,634	
2042	2,796	0	1,838	4,634	
2043	2,796	0	1,838	4,634	
2044	2,796	0	1,838	4,634	
2045	2,796	0	1,838	4,634	
2046	2,796	0	1,838	4,634	

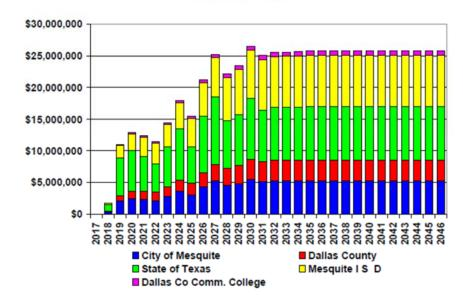
Town East & Skyline TIRZ No. 9 Potential Revenue Impact by Jurisdiction

Town East / Skyline Industrial District TIF #9

Tax Revenue Impact, Cumulative 2017 through 2046

New Economic Impact to Applicable Jurisdictions:

\$646.7 Million



Town East / Skyline Industrial District TIF #9 Cumulative Tax Revenue by Jurisdiction 2017 through 2046

TOTAL	\$370,698,000	\$255,998,000	\$626,696,000
Dallas Co Comm. College	\$9,982,000	\$5,127,000	\$15,109,000
Mesquite I S D	\$117,304,000	\$67,548,000	\$184,852,000
State of Texas	\$113,289,000	\$110,209,000	\$223,498,000
Dallas County	\$42,784,000	\$32,626,000	\$75,410,000
City of Mesquite	\$87,339,000	\$40,488,000	\$127,827,000
	Direct	Indirect	Total Direct & Indirect Taxes

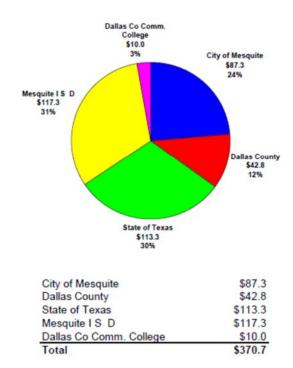
23

Town East & Skyline TIRZ No. 9 Potential Cumulative Impact by Jurisdiction

Town East / Skyline Industrial District TIF #9
Cumulative Tax Revenue by Jurisdiction
2017 through 2046

Total	\$626.7 M
Dallas Co Comm. College	\$15.1 M
Mesquite I S D	\$184.9 M
State of Texas	\$223.5 M
Dallas County	\$75.4 M
City of Mesquite	\$127.8 M

Town East / Skyline Industrial District TIF #9 Investment-Grade Direct Tax Revenue by Jurisdiction 2017 through 2046



24

Tax Increment Captured Value Annual Revenue Projections with Expansion 2017-2026

CITY OF MESQUITE, TEXAS Town East / Skyline TIF #9 - Expansion 2017	-									
	- %			5						
s of October 2017										
	Base Year 2016-17	Proposed 2017-18	Proposed 2018-19	Proposed 2019-20	Proposed 2020-21	Proposed 2021-22	Proposed 2022-23	Proposed 2023-24	Proposed 2024-25	Proposed 2025-26
TF Base Value & Cummulative Growth (for calculations)	-	-	-	-	-					The second second
	\$165,554,006	\$ 177,142,786 7.0%	\$ 187,771,354 6.0%	\$ 197,159,921 5.0%	\$ 205,046,318	\$ 213,248,171	\$ 220,711,857 3.5%	\$ 227,333,213 3.0%	\$ 231,879,877	\$ 236,517,47
Projected % growth in taxable value	-	7.0%	6.0%	5.0%	4.0%	4.0%	3.5%	3.0%	2.0%	2.0%
axable Value Changes:	1									
Beginning TIF Value Increase		\$ -	\$ 11,588,780	\$ 28,845,298	\$ 63,233,865	\$ 71,120,262	\$ 79,322,115	\$ 86,785,801	\$ 93,407,157	\$ 97,953,8
Appraised Value Annual Growth		11,588,780	10,628,567	9,388,568	7,886,397	8,201,853	7,463,686	6,621,356	4,546,664	4,637,5
Development:										
Neighborhood Wal-Mart		-	4,026,600	-	- 2	- 2			-	
Quick Trip - Military		-	2,601,350		-	-		-		
IDI		-	-	25,000,000	-			-	-	
+	_									-
TIF Value Increase	-1	\$ 11,588,780	\$ 28,845,298	\$ 63,233,865	\$ 71,120,262	\$ 79,322,115	\$ 86,785,801	\$ 93,407,157	\$ 97,953,821	\$ 102,591,4
ity Tax Rate		0.6870	0.7340	0.7340	0.7340	0.7340	0.7340	0.7340	0.7340	0.7340
IF Participation Percentage		75%	75%	75%	75%	75%	75%	75%	75%	75%
Revenues:										
City of Mesquite		\$ 59,711	\$ 158,793	\$ 348,102	\$ 391,517	\$ 436,668	\$ 477,756	\$ 514,206	\$ 539,236	\$ 564,76
Original TIF Zone Revenue		\$ 59,711	\$ 158,793	\$ 348,102	\$ 391,517	\$ 436,668	\$ 477,756	\$ 514,206	\$ 539,236	\$ 564,7
7		I	1	1	1			1	1	1
EXPANSION AREA DECEMBER 2017		Base Year								
TIF Base Value & Cummulative Growth		\$ 101,181,020	\$ 107,251,881	\$ 112,614,475	\$ 117,119,054	\$ 121,803,816	\$ 126,066,950	\$ 129,848,959	\$ 132,445,938	\$ 135,094,8
Taxable Value Changes:										
Beginning TIF Value	_			21,070,861	28,433,455	32,938,034	37,622,796	41,885,930	45,667,939	48,264,9
	-1									
Appraised Value Annual Growth			6,070,861	5,362,594	4,504,579	4,684,762	4,263,134	3,782,009	2,596,979	2,648,9
Development:										
Development: Fed Ex			15,000,000		_		-			
Vista Crossing / Quick Trip			15,000,000	2,000,000	-			1		
				-						
Total Expansion Area TIF Value Increase			\$ 21,070,861	\$ 28,433,455	\$ 32,938,034	\$ 37,622,796	\$ 41,885,930	\$ 45,667,939	\$ 48,264,918	\$ 50,913,8
City Tax Rate			0.7340	0.7340	0.7340	0.7340	0.7340	0.7340	0.7340	0.7340
TIF Participation Percentage			75%	75%	75%	75%	75%	75%	75%	75%
Expansion Area Revenue		,	\$ 115,995	\$ 156,526	\$ 181,324	\$ 207,113	\$ 230,582	\$ 251,402	\$ 265,698	\$ 280,2
OTAL REVENUES ALL AREAS		\$ 59,711	\$ 274,788	\$ 504,629	\$ 572,841	\$ 643,782	\$ 708,338	\$ 765,608	\$ 804.934	\$ 845.0
OTHE REPEROES ALL AREAS		90,111	214,100	204,023	4 312,041	940,102	4 100,330	700,000	004,004	040,0

Tax Increment Captured Value Annual Revenue Projections with Expansion 2027-2036

own East / Skyline TIF #9 - Expansion 2017										
as of October 2017										
	Proposed									
	2026-27	2027-28	2028-29	2029-30	2030-31	2031-32	2032-33	2033-34	2034-35	2035-36
IF Base Value & Cummulative Growth (for calculations)	\$237,700,062	\$ 238,888,562	\$ 240,083,005	\$ 241,283,420	\$ 242,489,837	\$ 243,702,286	\$ 244,920,798	\$ 246,145,402	\$ 247,376,129	\$ 248,613,009
Projected % growth in taxable value	0.5%	0.5%	0.5%	0.5%	0.5%	0.5%	0.5%	0.5%	0.5%	0.5%
axable Value Changes:	_								-	
Beginning TIF Value Increase	\$ 102 501 418	\$ 103 774 006	\$ 104 062 506	\$ 106 156 040	\$ 107 357 364	£ 100 562 701	\$ 100 776 230	\$ 110 994 742	\$ 112,219,346	\$ 113 450 073
Deginning fir value increase	\$ 102,391,410	\$ 103,774,000	\$ 104,502,500	\$ 100,130,343	\$ 107,337,304	\$ 100,303,701	\$ 103,770,230	\$110,554,742	\$ 112,215,540	\$ 115,450,07
Appraised Value Annual Growth	1,182,587	1,188,500	1,194,443	1,200,415	1,206,417	1,212,449	1,218,511	1,224,604	1,230,727	1,236,88
Development:										
Neighborhood Wal-Mart		-	-	-	-	-		-	-	
Quick Trip - Military						-		-		
IDI	-			-		-		-	-	
TIF Value Increase	\$103,774,006	\$ 104,962,506	\$ 106,156,949	\$ 107,357,364	\$108,563,781	\$ 109,776,230	\$ 110,994,742	\$112,219,346	\$113,450,073	\$ 114,686,953
ity Tax Rate	0.7340	0.7340	0.7340	0.7340	0.7340	0.7340	0.7340	0.7340	0.7340	0.7340
IF Participation Percentage	75%	75%	75%	75%	75%	75%	75%	75%	75%	75%
evenues:	†									
City of Mesquite	571,276	\$ 577,819	\$ 584,394	\$ 591,002	\$ 597,644	\$ 604,318	\$ 611,026	\$ 617,767	\$ 624,543	\$ 631,352
Original TIF Zone Revenue	\$ 571,276	\$ 577,819	\$ 584,394	\$ 591,002	\$ 597,644	\$ 604,318	\$ 611,026	\$ 617,767	\$ 624,543	\$ 631,352
XPANSION AREA DECEMBER 2017										
TIF Base Value & Cummulative Growth	\$ 135,770,331	\$ 136,449,182	\$ 137,131,428	\$ 137,817,085	\$ 138,506,171	\$ 139,198,702	\$ 139,894,695	\$ 140,594,169	\$ 141,297,140	\$ 142,003,625
Taxable Value Changes:	+									
Beginning TIF Value	50,913,836	51,589,311	52,268,162	52,950,408	53,636,065	54,325,151	55,017,682	55,713,675	56,413,149	57,116,120
Appraised Value Annual Growth	675,474	678,852	682,246	685,657	689,085	692,531	695,994	699,473	702,971	706,486
Development										
Development: Fed Ex	-	-	_		-	-	-	-	_	-
Vista Crossing / Quick Trip	- :	-	-				- :	-	-	-
	-									
Total Expansion Area TIF Value Increase	\$ 51,589,311	\$ 52,268,162	\$ 52,950,408	\$ 53,636,065	\$ 54,325,151	\$ 55,017,682	\$ 55,713,675	\$ 56,413,149	\$ 57,116,120	\$ 57,822,605
City Tax Rate	0.7340	0.7340	0.7340	0.7340	0.7340	0.7340	0.7340	0.7340	0.7340	0.7340
TIF Participation Percentage	75%	75%	75%	75%	75%	75%	75%	75%	75%	75%
Expansion Area Revenue	\$ 283,999	\$ 287,736	\$ 291,492	\$ 295,267	\$ 299,060	\$ 302,872	\$ 306,704	\$ 310,554	\$ 314,424	\$ 318,313
OTAL REVENUES ALL AREAS	\$ 855,275	\$ 865,555	\$ 875,886	\$ 886,269	\$ 896,704	\$ 907.190	\$ 917,730	\$ 928,322	\$ 938,967	\$ 949,665

Tax Increment Captured Value Annual Revenue Projections with Expansion 2037-2046

CITY OF MESQUITE, TEXAS											
own East / Skyline TIF #9 - Expansion 2017											
s of October 2017											
											Total
	Proposed	Proposed	Proposed	Proposed	Proposed	Proposed	Proposed	Proposed	Proposed	Proposed	All
	2036-37	2037-38	2038-39	2039-40	2040-41	2041-42	2042-43	2043-44	2044-45	2045-46	Years
TF Base Value & Cummulative Growth (for calculations)	\$ 249,856,074	\$ 251,105,355	\$ 252,360,881	\$ 253,622,686	\$ 254,890,799	\$ 256,165,253	\$257,446,079	\$ 258,733,310	\$ 260,026,976	\$ 261,327,111	
Projected % growth in taxable value	0.5%	0.5%	0.5%	0.5%	0.5%	0.5%	0.5%	0.5%	0.5%	0.5%	
axable Value Changes:											
Beginning TIF Value Increase	\$ 114 686 953	\$ 115,930,018	\$ 117 179 299	\$ 118 434 825	\$ 119 696 630	\$ 120 964 743	\$ 122 239 197	\$ 123 520 023	\$ 124 807 254	\$ 126 100 920	
Dogitiming in Value moreage	\$114,000,000	\$ 110,000,010	V 111,110,200	\$110,404,020	4110,000,000	\$ 120,004,140	\$ 122,200,107	\$ 120,020,020	\$ 124,007,204	\$ 120,100,020	
Appraised Value Annual Growth	1,243,065	1,249,280	1,255,527	1,261,804	1,268,113	1,274,454	1,280,826	1,287,230	1,293,667	1,300,135	
Development:										-	
Neighborhood Wal-Mart	-				-	-	-				
Quick Trip - Military				-	-		-				
IDI	-	-	-	-	-	-	-	-	-	-	
TIF Value Increase	\$115,930,018	\$117,179,299	\$ 118,434,825	\$119,696,630	\$120,964,743	\$ 122,239,197	\$123,520,023	\$124,807,254	\$126,100,920	\$127,401,055	
ity Tax Rate	0.7340	0.7340	0.7340	0.7340	0.7340	0.7340	0.7340	0.7340	0.7340	0.7340	
IF Participation Percentage	75%	75%	75%	75%	75%	75%	75%	75%	75%	75%	
Revenues:											
City of Mesquite	\$ 638,195	\$ 645,072	\$ 651,984	\$ 658,930	\$ 665,911	\$ 672,927	\$ 679,978	\$ 687,064	\$ 694,186	\$ 701,343	\$16,197,4
Original TIF Zone Revenue	\$ 638,195	\$ 645,072	\$ 651,984	\$ 658,930	\$ 665,911	\$ 672,927	\$ 679,978	\$ 687,064	\$ 694,186	\$ 701,343	\$16,197,4
TO A DECEMBED 204											
XPANSION AREA DECEMBER 2017	A 4 4 5 7 4 5 6 4 5			A 00F 000	A	A 440 047 040	* * * * * * * * * * * * * * * * * * * *	A 447 704 470	* * * * * * * * * * * * * * * * * * * *	A 110 005 700	
TIF Base Value & Cummulative Growth	\$ 142,713,643	\$ 143,427,212	\$ 144,144,348	\$ 144,865,069	\$ 145,589,395	\$ 146,317,342	\$ 147,048,928	\$ 147,784,173	\$ 148,523,094	\$ 149,265,709	
Taxable Value Changes:											
Beginning TIF ∀alue	57,822,605	58,532,623	59,246,192	59,963,328	60,684,049	61,408,375	62,136,322	62,867,908	63,603,153	64,342,074	
Appraised Value Annual Growth	710,018	713,568	717,136	720,722	724,325	727,947	731,587	735,245	738,921	742,615	
Development:							- 5	ē <u>i</u>	á		
Fed Ex Vista Crossing / Quick Trip	-	-	-	•	-			4.		-	
vista Crossing / Quick Trip		:	:	:		:	:	:	<u> </u>	- :	
Total Expansion Area TIF Value Increase	\$ 58,532,623	\$ 59,246,192	\$ 59,963,328	\$ 60,684,049	\$ 61,408,375	\$ 62,136,322	\$ 62,867,908	\$ 63,603,153	\$ 64,342,074	\$ 65,084,689	
City Tax Rate	0.7340	0.7340	0.7340	0.7340	0.7340	0.7340	0.7340	0.7340	0.7340	0.7340	
TIF Participation Percentage	75%	75%	75%	75%	75%	75%	75%	75%	75%	75%	
Expansion Area Revenue	\$ 322,222	\$ 326,150	\$ 330,098	\$ 334,066	\$ 338,053	\$ 342,060	\$ 346,088	\$ 350,135	\$ 354,203	\$ 358,291	\$ 8,100,7
OTAL REVENUES ALL AREAS	\$ 960,417	\$ 971,222	\$ 982,082	\$ 992,996	\$ 1,003,964	\$ 1,014,987	\$ 1,026,066	\$ 1,037,199	\$ 1,048,389	\$ 1,059,634	\$24,298,15
	1										I

Tax Increment Captured Value Annual Expenditure Projections with Expansion 2017-2026

CITY OF MESQUITE, TEXAS			Ì							
Town East / Skyline TIF #9 - Expansion 2017										
As of October 2017										
	Base Year	Proposed	Proposed	Proposed	Proposed	Proposed	Proposed	Proposed	Proposed	Proposed
	2016-17	2017-18	2018-19	2019-20	2020-21	2021-22	2022-23	2023-24	2024-25	2025-26
EXPENDITURES:										
City Administrative Fee		\$ 50,000	\$ 50,000	\$ 50,000	\$ 50,000	\$ 50,000	\$ 50,000	\$ 50,000	\$ 50,000	\$ 50,000
Economic Development Incentives		-	-	-	100,000	150,000	200,000	200,000	200,000	200,000
Skyline Dr Reconstruction (\$5,400,000 bonds debt service)			230,000	438,000	438,000	438,000	438,000	438,000	438,000	438,000
Screening Walls		-	-			-	-	100,000	100,000	175,000
Heritage Trail Extension (Peachtree)			- 2	-		-	2			
ROWS Lights/Signals		-	-	-		-		-	-	-
TOTAL EXPENDITURES ALL AREAS	· ·	\$ 50,000	\$ 280,000	\$ 488,000	\$ 588,000	\$ 638,000	\$ 688,000	\$ 788,000	\$ 788,000	\$ 863,000
Excess (Deficiency) Revenues over		9,711	(5,212)	16,629	(15,159)	5,782	20,338	(22,392)	16,934	(17,954)
Expenditures	U.									
Beginning Fund Balance, Oct 1			9,711	4,500	21,128	5,969	11,751	32,089	9,697	26,631
Ending Fund Palance Con 20		0.744	6 4500	6 04 400	6 5000	6 44.754	6 20.000	6 0.607	6 00.024	e 0.070
Ending Fund Balance, Sep 30		\$ 9,711	\$ 4,500	\$ 21,128	\$ 5,969	\$ 11,751	\$ 32,089	\$ 9,697	\$ 26,631	\$ 8,678

Tax Increment Captured Value Annual Expenditure Projections with Expansion 2027-2036

CITY OF MESQUITE, TEXAS										
Town East / Skyline TIF #9 - Expansion 2017										
As of October 2017										
	Proposed									
	2026-27	2027-28	2028-29	2029-30	2030-31	2031-32	2032-33	2033-34	2034-35	2035-36
EXPENDITURES:										
City Administrative Fee	\$ 50,000	\$ 50,000	\$ 50,000	\$ 50,000	\$ 50,000	\$ 50,000	\$ 50,000	\$ 50,000	\$ 50,000	\$ 50,000
Economic Development Incentives	200,000	200,000	200,000	200,000	200,000	200,000	200,000	200,000	200,000	200,000
Skyline Dr Reconstruction (\$5,400,000 bonds debt service)	438,000	438,000	438,000	438,000	438,000	438,000	438,000	438,000	438,000	438,000
Screening Walls	175,000	175,000	175,000	175,000	175,000	175,000	175,000	200,000	200,000	-
Heritage Trail Extension (Peachtree)			-		-	-	-			
ROWS Lights/Signals			-	-	-	100,000	70,000	40,000	50,000	240,000
	-			:						
TOTAL EXPENDITURES ALL AREAS	\$ 863,000	\$ 863,000	\$ 863,000	\$ 863,000	\$ 863,000	\$ 963,000	\$ 933,000	\$ 928,000	\$ 938,000	\$ 928,000
	1		1		1	· ·				
Excess (Deficiency) Revenues over	(7,725	2,555	12,886	23,269	33,704	(55,810)	(15,270)	322	967	21,665
Expenditures										
Beginning Fund Balance, Oct 1	8,678	953	3,508	16,394	39,662	73,366	17,557	2,286	2,608	3,575
Ending Fund Balance, Sep 30	\$ 953	\$ 3,508	\$ 16,394	\$ 39,662	\$ 73,366	\$ 17,557	\$ 2,286	\$ 2,608	\$ 3,575	\$ 25,240

Tax Increment Captured Value Annual Expenditure Projections with Expansion 2037-2046

CITY OF MESQUITE, TEXAS											
Town East / Skyline TIF #9 - Expansion 2017											
As of October 2017											
											Total
	Proposed	Proposed	Proposed	Proposed	Proposed	Proposed	Proposed	Proposed	Proposed	Proposed	All
	2036-37	2037-38	2038-39	2039-40	2040-41	2041-42	2042-43	2043-44	2044-45	2045-46	Years
EXPENDITURES:											
City Administrative Fee	\$ 50,000	\$ 50,000	\$ 50,000	\$ 50,000	\$ 50,000	\$ 50,000	\$ 50,000	\$ 50,000	\$ 50,000	\$ 50,000	\$ 1,450,000
Economic Development Incentives	200,000	200,000	200,000	200,000	200,000	200,000	200,000	200,000	200,000	200,000	5,050,000
Skyline Dr Reconstruction (\$5,400,000 bonds debt service)	438,000	440,000	86,000	-	-		-	2		-	8,640,000
Screening Walls		- 2	-	- 4	140		-	-	12	1.6	2,000,000
Heritage Trail Extension (Peachtree)	250,000	250,000	250,000	250,000	-	2	-		14	- 2	1,000,000
ROWS Lights/Signals	-			-			-		-	-	500,000
			<u> </u>								
TOTAL EXPENDITURES ALL AREAS	\$ 938,000	\$ 940,000	\$ 586,000	\$ 500,000	\$ 250,000	\$ 250,000	\$ 250,000	\$ 250,000	\$ 250,000	\$ 250,000	\$18,640,000
				r					1		
Excess (Deficiency) Revenues over	22,417	31,222	396,082	492,996	753,964	764,987	776,066	787,199	798,389	809,634	5,658,196
Expenditures											
Beginning Fund Balance, Oct 1	25,240	47,657	78,879	474,961	967,957	1,721,921	2,486,908	3,262,974	4,050,173	4,848,562	
Ending Fund Balance, Sep 30	\$ 47,657	\$ 78,879	\$ 474,961	\$ 967,957	\$ 1,721,921	\$ 2,486,908	\$ 3,262,974	\$ 4,050,173	\$ 4,848,562	\$ 5,658,196	\$ 5,658,196

Expanded Town East & Skyline TIRZ No. 9 Project Plan and Costs

CITY OF MESO Town East / Skyline TIF #9 As of October	- Exp	oansion 2	2017					
TAXABLE VAL	UE							
TIF Tax Value at End of Life - projected				\$ 4	10,592,820			
Base Tax Year Value - Original Area (2016 Tax Year) Base Tax Year Value - Expanded Area (2017 Tax Year)	165,554,00 101,181,02 266,735,02							
Value Increase	\$ 143,857,794							
Percent Increase	Percent Increase							
REVENUES	6							
Total Projected Revenues - Original Area Total Projected Revenues - Expanded Area	\$	16,197,485 8,100,711						
TOTAL PROJECTED REVENUES	\$	24,298,196						
EXPENDITURES/PR	OJEC	TS						
DESCRIPTION	A	MOUNT	FREQUENCY		TOTAL			
City Administration Fee	\$	50,000	per year	\$	1,450,000			
Economic Development Incentives	\$	200,000	per year (as available)	\$	5,050,000			
Skyline Drive Reconstruction (\$5,400,000 bonds debt service)	\$	432,000	per year (20 yr bonds)	\$	8,640,000			
				\$	2,000,000			
Screening Walls								
Screening Walls Heritage Trail Extension (Peachtree)				\$	1,000,000			
<u>*</u>				\$	1,000,000 500,000			
Heritage Trail Extension (Peachtree)								

ORDINANCE NO. 4466

AN ORDINANCE OF THE CITY OF MESQUITE, TEXAS, DESIGNATING A CERTAIN AREA AS A TAX INCREMENT FINANCING DISTRICT TO BE KNOWN AS THE TOWN EAST/SKYLINE TAX INCREMENT FINANCE REINVESTMENT ZONE NO. NINE, CITY OF MESQUITE, TEXAS; ESTABLISHING THE BOUNDARIES THEREOF; ESTABLISHING A BOARD OF DIRECTORS FOR SUCH REINVESTMENT ZONE AND OTHER MATTERS RELATING THERETO; PROVIDING FOR A REPEALER CLAUSE; PROVIDING FOR A SEVERABILITY CLAUSE; AND DECLARING AN EFFECTIVE DATE THEREOF.

WHEREAS, the City Council of the City of Mesquite, Texas (the "City"), desires to promote the development or redevelopment of a certain contiguous geographic area within its jurisdiction by the designation of a reinvestment zone in compliance with Section 311.005(a)(2) of the Tax Increment Financing Act, V.T.C.A., Tax Code, Chapter 311 (the "Act") for tax increment financing; and

WHEREAS, the boundaries of the proposed reinvestment zone are generally described in Exhibit "A" attached hereto and made a part hereof for all purposes, such boundaries being depicted as the shaded area on the map attached hereto as Exhibit "B" and made a part hereof for all purposes; and

WHEREAS, in compliance with the Act, a preliminary reinvestment zone financing plan for the proposed reinvestment zone has been prepared; and

WHEREAS, in compliance with the Act, the City has set a public hearing to hear comments on the creation of the proposed reinvestment zone and its benefits to the City and the property in the proposed reinvestment zone; and

WHEREAS, a public hearing has been set for 7:00 p.m. on December 19, 2016, such date being at least seven days after the date of publication of the notice of such public hearing in a newspaper of general circulation in the City; and

WHEREAS, the City held such public hearing after publishing notice of such public hearing as required by law; and

WHEREAS, the City has provided a reasonable opportunity for the owners of property within the proposed reinvestment zone to protest the inclusion of their property in the proposed reinvestment zone; and

WHEREAS, at such hearing the City invited all interested persons to speak for or against the creation of the proposed reinvestment zone, the boundaries of the proposed reinvestment zone and/or the concept of tax increment financing; and

WHEREAS, the proponents of the reinvestment zone offered evidence, both oral and documentary, in favor of all of the foregoing matters relating to the creation of the reinvestment zone, and opponents of the reinvestment zone, if any, appeared to contest creation of the reinvestment zone.

Town East & Skyline TIRZ No. 9 Designation Ordinance No. 4466

Eco Dev/Creation of Town East/Skyline TIF Reinvestment Zone No. Nine/December 19, 2016 Page 2 of 9

NOW, THEREFORE, BE IT ORDAINED BY THE CITY COUNCIL OF THE CITY OF MESOUITE, TEXAS:

<u>SECTION 1.</u> That the facts and recitations contained in the preamble of this ordinance are hereby found and declared to be true and correct.

<u>SECTION 2.</u> That the City Council, after conducting such hearing and having heard such evidence and testimony, has made the following additional findings and determinations based on the testimony and evidence presented to it:

- a. That a preliminary reinvestment zone financing plan for the proposed reinvestment zone has been prepared, a public hearing on the adoption of the reinvestment zone has been properly held and conducted, that notice of such hearing has been published as required by law and that owners of property within the proposed reinvestment zone have been given a reasonable opportunity to protest the inclusion of their property in the proposed reinvestment zone; and
- b. That the boundaries of the reinvestment zone should be the boundaries generally described in Exhibit "A" attached hereto and made a part hereof for all purposes, such boundaries being depicted as the shaded area on the map attached hereto as Exhibit "B" and made a part hereof for all purposes; and
- c. That the reinvestment zone as described in Exhibit "A" attached hereto and as depicted as the shaded area on the map attached hereto as Exhibit "B" is a contiguous geographic area located wholly within the corporate limits of the City; and
- That improvements in the reinvestment zone created herein will significantly enhance the value of all the taxable real property in the reinvestment zone and will be of general benefit to the City; and
- e. That the reinvestment zone as described in Exhibit "A" attached hereto and as depicted as the shaded area on the map attached hereto as Exhibit "B" meets the criteria for the creation of a reinvestment zone as set forth in Section 311.005 of the Act in that the area within the proposed reinvestment zone is predominately open or undeveloped and, because of obsolete platting, deterioration of structures or site improvements, or other factors, substantially impairs or arrests the sound growth of the City; and
- f. That 30 percent or less of the property in the proposed reinvestment zone, excluding property that is publicly owned, is used for residential purposes, which is defined in the Act as property occupied by a house having fewer than five living units; and
- g. That the total appraised value of taxable real property in the proposed reinvestment zone according to the most recent appraisal rolls of the City, together with the total appraised value of taxable real property in existing reinvestment zones within the City, according to the most recent appraisal rolls of the City, does not exceed 25 percent of the total appraised value of taxable real property in the City and in the industrial districts created by the City; and

Eco Dev/Creation of Town East/Skyline TIF Reinvestment Zone No. Nine/December 19, 2016 Page 3 of 9

- That the improvements in the reinvestment zone will significantly enhance the value of all taxable real property in the reinvestment zone; and
- That development or redevelopment of the property in the proposed reinvestment zone will not occur solely through private investment in the reasonably foreseeable future; and
- That the proposed reinvestment zone will promote development or redevelopment of the property within the proposed reinvestment zone.

SECTION 3. That pursuant to the Act, the City hereby designates the property located within the boundaries described in Exhibit "A" attached hereto and made a part hereof for all purposes and being depicted as the area shaded on the map attached hereto as Exhibit "B" and made a part hereof for all purposes, to be a reinvestment zone for tax increment financing and such reinvestment zone is hereby designated and shall be named the Town East/Skyline Tax Increment Finance Reinvestment Zone No. Nine, City of Mesquite, Texas (the "Town East/Skyline Reinvestment Zone").

SECTION 4. That the Town East/Skyline Reinvestment Zone shall take effect on December 19, 2016, immediately upon passage of this ordinance, and that the termination of the Town East/Skyline Reinvestment Zone shall occur on the earlier of: (i) December 31, 2046; or (ii) an earlier or later termination date designated by an ordinance adopted under Section 311.007(c) of the Act; or (iii) on the date on which all project costs and tax increment bonds, if any, and the interest thereon, and other obligations of the Town East/Skyline Reinvestment Zone have been paid in full.

<u>SECTION 5.</u> That there is hereby created a board of directors for the Town East/Skyline Reinvestment Zone which shall consist of seven members. The Board of Directors for the Town East/Skyline Reinvestment Zone ("Board") shall be appointed by the City Council as follows:

- a. The initial Board shall be appointed by the governing body of the City within 60 days after the passage of this ordinance or within a reasonable time thereafter. All members appointed to the Board shall meet the eligibility requirements as set forth in the Act.
- b. The terms of the Board members shall be for two-year terms. Each year the City Council shall appoint one member of the Board to serve as Chairman of the Board for a term of one year that begins on January 1 of the following year. The Board shall elect from its members, a Vice Chairman to preside in the absence of the Chairman or when there is a vacancy in the office of Chairman, and other officers as it considers appropriate.
- c. The Board shall make recommendations to the City Council concerning the administration of the Act in the Town East/Skyline Reinvestment Zone. The Board shall prepare and adopt a project plan and reinvestment zone financing plan for the Town East/Skyline Reinvestment Zone and must submit such plans to the City Council for its approval. The Board shall possess all powers necessary to prepare,

Town East & Skyline TIRZ No. 9 Designation Ordinance No. 4466

Eco Dev/Creation of Town East/Skyline TIF Reinvestment Zone No. Nine/December 19, 2016 Page 4 of 9

implement, and monitor the project plan for the Town East/Skyline Reinvestment Zone as the City Council considers advisable, including the submission of an annual report on the status of the Town East/Skyline Reinvestment Zone provided, however, the Board is not authorized to issue bonds, impose taxes or fees, exercise the power of eminent domain or give final approval to the project plan for the Town East/Skyline Reinvestment Zone.

SECTION 6. That there is hereby created and established a tax increment fund for the Town East/Skyline Reinvestment Zone ("Tax Increment Fund") which may be divided into such subaccounts as may be authorized by subsequent resolution or ordinance, into which 75 percent of the tax increments of the City (as described in Section 311.012 of the Act, as amended), less any of the amounts not required to be paid into the Tax Increment Fund pursuant to the Act, are to be deposited. The Tax Increment Fund and any subaccounts are to be maintained in an account at the depository bank of the City and shall be secured in the manner prescribed by law. In addition, all revenues from the sale of any tax increment bonds or notes, revenues from the sale of any property acquired as part of the tax increment financing plan and other revenues to be used in the Town East/Skyline Reinvestment Zone shall be deposited into the Tax Increment Fund or subaccount from which money may be disbursed only to satisfy claims of holders of tax increment bonds or notes issued for the Town East/Skyline Reinvestment Zone, to pay project costs for the Town East/Skyline Reinvestment Zone, to make payments pursuant to an agreement made under Section 311.010(b) of the Act dedicating revenue from the Tax Increment Fund, or to repay other obligations incurred for the Town East/Skyline Reinvestment Zone.

SECTION 7. That all ordinances or portions thereof in conflict with the provisions of this ordinance, to the extent of such conflict, are hereby repealed. To the extent that such ordinances or portions thereof are not in conflict herewith, the same shall remain in full force and effect.

SECTION 8. That should any word, sentence, clause, paragraph or provision of this ordinance be held to be invalid or unconstitutional, the validity of the remaining provisions of this ordinance shall not be affected and shall remain in full force and effect.

SECTION 9. That this ordinance shall take effect immediately upon passage of this ordinance.

DULY PASSED AND APPROVED by the City Council of the City of Mesquite, Texas, on the 19th day of December, 2016.

Stan Pickett Mayor

APPROVED:

a Land
B. d. Smith
City Attorney

Town East & Skyline TIRZ No. 9 Designation Ordinance No. 4466

Eco Dev/Creation of Town East/Skyline TIF Reinvestment Zone No. Nine/December 19, 2016 Page 5 of 9

EXHIBIT "A"

Town East/Skyline
Tax Increment Finance Reinvestment Zone No. Nine, City of Mesquite, Texas
General Boundary Description

BEGINNING at the intersection of the south right of way of Military Parkway and the east property line of the tract of land commonly known as 1305 Military Parkway;

THENCE north along the eastern property line of said tract to the northern right of way line of West Sevene Road;

THENCE west along the northern right of way line of West Scyene Road to its intersection with the eastern right of way line of IH 635;

THENCE north along the eastern right of way line of IH 635 to its intersection with the northern right of way line of Gross Road;

THENCE northwesterly along the northern right of way line of Gross Road to its intersection with the western right of way line of Peachtree Road;

THENCE southwesterly along the western right of way line of Peachtree Road to its intersection with the northern right of way line of Skyline Drive;

THENCE west along the northern right of way line of Skyline Drive to its intersection with the western right of way line of South Town East Boulevard;

THENCE south along the western right of way line of South Town East Boulevard to its intersection with the southern right of way of the Union Pacific Railroad;

THENCE west along the southern right of way of the Union Pacific Railroad to its intersection with the eastern right of way line of North Sam Houston Road;

THENCE southeasterly along the eastern right of way line of North Sam Houston Road to its intersection with the southern right of way line of Military Parkway;

THENCE east along the southern right of way line of Military Parkway to its intersection with the eastern property line of the property commonly known as 3303 Military Parkway;

THENCE north along the eastern property line of said tract to its intersection with the alley right of way line along the western boundary of the Peachtree Center Subdivision;

THENCE north along the western alley right of way line along the western boundary of the Peach Tree Center Subdivision until it turns east;

THENCE east along the northern alley right of way line along the northern boundary of the Peach Tree Center Subdivision until it intersects with the northern right of way line of Clary Drive;

Eco Dev/Creation of Town East/Skyline TIF Reinvestment Zone No. Nine/December 19, 2016

THENCE east along the northern right of way line of Clary Drive until it intersects with the western right of way line of North Peachtree Road;

THENCE south along the western right of way line of North Peachtree Road until it intersects with the southern right of way line of Military Parkway;

THENCE east along the southern right of way line of Military Parkway/West Seyene Road until its intersection with the east property line of the tract of land commonly known as 1305 Military Parkway and to the point of beginning;

SAVE AND EXCEPT and specifically excluding the following described tract of land consisting of approximately 60.31 acres which is located within the Skyline Tax Increment Finance Reinvestment Zone No. Seven, City of Mesquite, Texas, to-wit:

BEING a tract of land situated in the Daniel Tanner Survey,
Abstract No. 1426, in the City of Mesquite, Dallas County, Texas,
and being part of that called 85.204 acre tract of land described in
deed to The City of Mesquite, Texas, as recorded in Volume 95191,
Page 00916 of the Deed Records of Dallas County, Texas
(D.R.D.C.T.), and being more particularly described as follows:

COMMENCING at a 1/2-inch found iron rod for the west corner of Lot 1, Block 1 of Peachtree/Gross Addition, and addition to the City of Mesquite, Texas, as recorded in Volume 99074, Page 00009, D.R.D.C.T., said point being on the easterly right-of-way line of Peachtree Road (a 100 foot wide public right-of-way) as described in deed recorded in Volume 71054, Page 0405, D.R.D.C.T., said point also being the most westerly north corner of that tract of land described in deed to Golden Shamrock Realty, Inc., as recorded in Volume 2001007, Page 02031, D.R.D.C.T.;

THENCE South 46 degrees 16 minutes 40 seconds West, along the common westerly line of said Golden Shamrock Realty tract and said easterly right-of-way line of Peachtree Road, a distance of 120.96 feet to a 1/2-inch set iron rod with yellow plastic cap stamped "HALFF ASSOC INC." (hereinafter referred to as "with cap") for the POINT OF BEGINNING;

THENCE South 43 degrees 43 minutes 20 seconds East, departing said common line along the southeasterly line of said Golden Shamrock Realty tract, a distance of 269.56 feet (deed 270.00 feet) to a 5/8-inch found iron rod for corner;

THENCE South 21 degrees 45 minutes 55 seconds East, continuing along said southeasterly line, a distance of 650.20 feet (deed 650.00 feet) to a 1/2-inch set iron rod with cap for the southwest corner of said Golden Shamrock Realty tract;

THENCE North 77 degrees 14 minutes 05 seconds East, along the southerly line of said Golden Shamrock Realty tract, a <u>distance of 312.75 feet (deed 313.33 feet)</u> to a 1/2-inch set iron rod with cap for the southeast corner of said Golden Shamrock Realty tract, said point being on the common westerly right-of-way line of Interstate

Town East & Skyline TIRZ No. 9 Designation Ordinance No. 4466

Eco Dev/Creation of Town East/Skyline TIF Reinvestment Zone No. Nine/December 19, 2016 Page 7 of 9

Highway 635 (L.B.J. Freeway, a variable width public right-of-way) and the easterly line of said City of Mesquite tract;

THENCE South 15 degrees 17 minutes 27 seconds East, along said common line, a distance of 503.14 feet to a point for corner, from which point a found aluminum TXDOT monument bears North 65 degrees 26 minutes 11 seconds East a distance of 0.68 feet;

THENCE South 09 degrees 56 minutes 00 seconds East, continuing along said common line, a distance of 250.56 feet to a point for corner, from which point a found aluminum TXDOT monument bears North 63 degrees 51 minutes 49 seconds East a distance of 0.74 feet:

THENCE South 02 degrees 28 minutes 33 seconds East, continuing along said common line, a distance of 800.01 feet to a 1/2-inch set iron rod with cap for corner;

THENCE South 06 degrees 24 minutes 28 seconds East, continuing along said common line, a distance of 311.76 feet to a 1/2-inch found iron rod with cap stamped "BRITTAIN AND CRAWFORD" for the northeast corner of Lots 2 and 3, Block 1, Peachtree Center, an addition to the City of Mesquite as recorded in Volume 2003092, Page 00027, D.R.D.C.T.;

THENCE departing said common line and along the northerly line of said Peachtree Center addition, the following courses and distances:

North 70 degrees 39 minutes 48 seconds West a distance of 578.50 feet to a found 2-inch diameter disk stamped "MLA RPLS #4873" for corner;

North 19 degrees 20 minutes 12 seconds East a distance of 60.00 feet to a 1/2-inch found iron rod with cap stamped "BRITTAIN AND CRAWFORD" for corner;

North 70 degrees 39 minutes 48 seconds West a distance of 70.00 feet to a 1/2-inch found iron rod with cap stamped "BRITTAIN AND CRAWFORD" for corner;

South 80 degrees 33 minutes 59 seconds West a distance of 124.66 feet to a found 2-inch diameter disk stamped "MLA RPLS #4873" for corner;

North 05 degrees 37 minutes 15 seconds East a distance of 103.27 feet to a point for corner from which a found 2-inch diameter disk stamped "MLA RPLS #4873" bears North 21 degrees 18 minutes 56 seconds East a distance of 0.26 feet;

North 84 degrees 22 minutes 45 seconds West a distance of 150.41 feet to a found 2-inch diameter disk stamped "MLA RPLS #4873" for the point of curvature of a tangent circular curve to the left having a radius of 535.10 feet whose chord bears South 82 degrees 19 minutes 40 seconds West a distance of 246.07 feet:

Westerly, along said circular curve to the left, through a central angle of 26 degrees 35 minutes 10 seconds, an arc distance of 248.29 feet to a found 2-inch diameter disk Eco Dev/Creation of Town East/Skyline TIF Reinvestment Zone No. Nine/December 19, 2016 Page 8 of 9

stamped "MLA RPLS #4873" for the point of tangency; South 69 degrees 02 minutes 05 seconds West a distance of 15.00 feet to a found 2-inch diameter disk stamped "MLA RPLS #4873" for corner,

North 65 degrees 11 minutes 14 seconds West a distance of 45.81 feet to a 1/2-inch set iron rod with cap for the most westerly northwest corner of said Peachtree Center addition, said point also being in the common westerly line of said City of Mesquite tract and the aforementioned easterly right-of-way line of Peachtree Road, said point being on a circular curve to the left having a radius of 759.73 feet whose chord bears North 31 degrees 03 minutes 06 seconds West a distance of 136.50 feet, said curve being non-tangent to the last described course:

THENCE Northwesterly, departing said northerly line of said Peachtree Center addition, along said common line between said City of Mesquite tract and said Peachtree Road and along said circular curve, through a central angle of 10 degrees 18 minutes 29 seconds, an arc distance of 136.68 feet to a 1/2-inch set iron rod with cap for the point of tangency;

THENCE North 36 degrees 12 minutes 20 seconds West, along said common line, a distance of 248.77 feet to a 1/2-inch set iron rod with cap for the point of curvature of a tangent circular curve to the right having a radius of 1,269.75 feet whose chord bears North 05 degrees 02 minutes 10 seconds East a distance of 1,674.13 feet:

THENCE Northerly, continuing along said common line and along said circular curve, through a central angle of 82 degrees 29 minutes 00 seconds, an arc distance of 1,827,94 feet to a 1/2-inch set iron rod with cap for the point of tangency;

THENCE North 46 degrees 16 minutes 40 seconds East, continuing along said common line, a distance of 341.44 feet to the POINT OF BEGINNING AND CONTAINING 2,626.887 square feet or 60.31 acres of land, more or less.

Town East & Skyline TIRZ No. 9 Designation Ordinance No. 4466

Eco Dev/Creation of Town East/Skyline TIF Reinvestment Zone No. Nine/December 19, 2016 Page 9 of 9

EXHIBIT "B"

Map Depicting Town East/Skyline
Tax Increment Finance Reinvestment Zone No. Nine, City of Mesquite, Texas

